EXHIBIT LIST

HUB DRIVE TAX INCREMENT FINANCING REDEVELOPMENT PLAN TIF Commission Hearing held on May 4, 2023 City Council Hearing opened on June 5, 2023

- 1. Hub Drive Tax Increment Financing Redevelopment Plan; Tax Increment Finance Cost-Benefit Analysis
- 2. Roster of the Tax Increment Financing Commission for the Hub Drive Tax Increment Financing Redevelopment Plan
- 3. Notice of TIF Commission public hearing sent to Taxing Districts on March 16, 2023, and return receipts
- 4. Affidavit of Publication of First Published Notice of Public Hearing relating to the Hub Drive Tax Increment Financing Plan and Notice of Request for Redevelopment Project Proposals, published in *The Examiner* on April 7, 2023
- 5. Notice of TIF Commission public hearing sent to property owners and taxpayers on April 21, 2023, and return receipts
- 6. Affidavit of Publication for Second Published Notice of Public Hearing relating to the Hub Drive Tax Increment Financing Plan, published in *The Examiner* on April 28, 2023
- 7. Sunshine Law Notice of TIF Commission Meeting posted on April 27, 2023
- 8. Resolution of TIF Commission

HUB DRIVE TAX INCREMENT FINANCING REDEVELOPMENT PLAN

INDEPENDENCE, MISSOURI

Plan submitted to City Clerk:

TIF COMMISSION APPROVAL:

May 4, 2023 2023-01

DATE: RESOLUTION No.

GOVERNING BODY APPROVAL:

DATE: ORDINANCE No.

TABLE OF CONTENTS

I. DEFINITIONS
II. TAX INCREMENT FINANCING
III. GENERAL DESCRIPTION OF PLAN AND PROJECT
A. Redevelopment Area
B. Redevelopment Plan
C. Redevelopment Project
D. Redevelopment Plan Objectives.
E. Requests for Proposals
IV. FINANCING
A. Estimated Redevelopment Project Costs
B. Payments in Lieu of Taxes
C. Economic Activity Taxes
D. TDD and CID Revenue
E. Chapter 100
F. Anticipated Type and Terms of Obligations
G. Evidence of Commitments to Finance
H. Administrative Expenses
V. MOST RECENT EQUALIZED ASSESSED VALUATION
VI. ESTIMATED EQUALIZED ASSESSED VALUATION AFTER REDEVELOPMENT 11
VII. GENERAL LAND USE & DESIGN CRITERIA11
VIII. PROVISIONS FOR AMENDING THE PLAN11
IX. REQUIRED STATUTORY FINDINGS11
A. Existing Conditions in Redevelopment Area11
B. Expectations for Development
C. Conforms to Comprehensive Plan of City
D. Date to Adopt Redevelopment Project
E. Date to Complete Redevelopment
F. Date to Retire Obligations
G. Land Acquisition
H. Relocation Assistance Plan For Businesses & Residences
I. Cost-Benefit Analysis
J. Gambling Establishment

- Exhibit 1: Legal Descriptions of Redevelopment Area and Redevelopment Project Area
- Exhibit 2: Map of Redevelopment Area and Redevelopment Project Area
- Exhibit 3: Specific Objectives of Redevelopment Plan
- Exhibit 4: Estimated Redevelopment Project Costs
- Exhibit 5: Sources and Uses of Funds
- Exhibit 6: Existing Conditions Study (Blight Study)
- Exhibit 7: Evidence of Commitments to Finance
- Exhibit 8: Relocation Assistance Plan For Businesses & Residences
- Exhibit 9: Affidavit
- Exhibit 10: Estimated Redevelopment Schedule

I. <u>DEFINITIONS</u>

As used in this Plan, the following terms shall have these meanings:

- A. "Act," the Real Property Tax Increment Allocation Redevelopment Act, Sections 99.800 to 99.865, R.S.Mo.
- B. "Blight Study," the study prepared by Sterrett Urban, LLC, attached hereto as Exhibit 6.
- C. "Blighted Area," an area which, by reason of the predominance of insanitary or unsafe conditions, deterioration of site improvements, or the existence of conditions which endanger life or property by fire and other causes, or any combination of such factors, retards the provision of housing accommodations or constitutes an economic or social liability or a menace to the public health, safety, or welfare in its present condition and use.
- D. "Blighting Factors," adverse conditions which constitute an economic or social liability or are detrimental to public health, safety or welfare in the Redevelopment Area, as identified in the Blight Study.
- E. "CID," a community improvement district to be created in accordance with the CID Act, the boundaries of which include property within the Redevelopment Area.
- F. "CID Act," the Community Improvement District Act, Sections 67.1401 to 67.1571, R.S.Mo.
- G. "CID EATS Revenue" all CID Revenue except for any revenue from the CID Special Assessment.
- H. "CID Revenue," any revenue generated within the CID received by, or on behalf of, the CID from any funding method authorized by the CID Act.
- I. "CID Special Assessment," any revenue generated within the CID received by, or on behalf of, a CID from any special assessment imposed as authorized by the CID Act.
- J. "City," City of Independence, Missouri.
- K. "Commission," the Tax Increment Financing Commission of the City.
- L. "County," Jackson County, Missouri.
- M. "Economic Activity Taxes," (a/k/a EATS) the total additional revenue from taxes which are imposed by the City, County and other Taxing Districts, and which are generated by economic activities within the Redevelopment Area over the amount of such taxes generated by economic activities within such Redevelopment Area in

the calendar year prior to the adoption of the Ordinance designating such Redevelopment Area, while Tax Increment Financing remains in effect, but excluding personal property taxes, taxes imposed on sales or charges for sleeping rooms paid by transient guests of hotels and motels, taxes levied pursuant to Section 70.500, R.S.Mo., taxes levied for the purpose of public transportation pursuant to Section 94.660, R.S.Mo., licenses, fees or special assessments other than PILOTS and interest and penalties thereon, and any other taxes excluded from tax increment financing by Missouri law. If a retail establishment relocates within one (1) year from one facility to another facility within the County and the Governing Body finds that the relocation is a direct beneficiary of Tax Increment Financing, then for purposes of this definition the EATS generated by the retail establishment shall equal the total additional revenues from EATS which are imposed by the City, County or other Taxing Districts over the amount of EATS generated by the retail establishment in the calendar year prior to its relocation to the Redevelopment Area.

- N. "Gambling Establishment," an excursion gambling boat as defined in Section 313.800, R.S.Mo., and any related business facility including any real property improvements which are directly and solely related to such business facility, whose sole purpose is to provide goods or services to an excursion gambling boat and whose majority ownership interest is held by a person licensed to conduct gambling games on an excursion gambling boat or licensed to operate an excursion gambling boat as provided in Sections 313.800 to 313.850, R.S.Mo.
- O. "Governing Body," the governing body of the City.
- P. "Obligations," bonds, loans, debentures, notes, special certificates, or other evidences of indebtedness issued by an issuer approved by the City, to pay or reimburse all or any portion of the Redevelopment Project Costs or to otherwise carry out a Redevelopment Project or to fund outstanding obligations.
- Q. "Ordinance," an ordinance enacted by the Governing Body.
- R. "Payment in Lieu of Taxes," (a/k/a PILOTS) those estimated revenues from real property in the area selected for a Redevelopment Project, which revenues according to the Redevelopment Project or Plan are to be used for a private use, which Taxing Districts would have received had the City not adopted Tax Increment Financing, and which would result from levies made after the time of the adoption of Tax Increment Financing during the time the current equalized value of real property in the Redevelopment Project Area exceeds the total initial equalized value of real property in such area until the designation is terminated pursuant to subsection 2 of Section 99.850. PILOTS which are due and owing shall constitute a lien against the real estate of the Redevelopment Project from which they are derived, the lien of which may be foreclosed in the same manner as a special assessment lien as provided in Section 88.861 R.S.Mo.
- S. "PILOTS Reimbursement Portion" fifty percent (50%) of the Payment in Lieu of

Taxes.

- T. "Project Improvements," those development activities undertaken within the Redevelopment Area intended to accomplish the objectives of the Plan.
- U. "Redeveloper," the business organization or other entity selected by the City to implement the Plan or a Redevelopment Project(s).
- V. "Redevelopment Agreement," the agreement between the Commission or the City and Redeveloper for the implementation of the Plan.
- W. "Redevelopment Area," the real property legally described on <u>Exhibit 1</u> and depicted on <u>Exhibit 2</u>.
- X. "Redevelopment Plan" or "Plan," the HUB Drive Increment Financing Redevelopment Plan.
- Y. "Redevelopment Project," any development project located within the Redevelopment Area that is in furtherance of the objectives of the Plan and that is approved pursuant to the Act and as described in greater detail in Section III.C. of this Plan.
- Z. "Redevelopment Project Area," the area selected and approved pursuant to the Act for a specific Redevelopment Project, which, subject to approval pursuant to the Act, shall be that area legally described on <u>Exhibit 1</u> and depicted on <u>Exhibit 2</u>.
- AA. "Redevelopment Project Costs" include the sum total of all reasonable or necessary costs incurred or estimated to be incurred, and any such costs incidental to the Plan and/or a Redevelopment Project, as applicable. Such costs include, but are not limited to the following:
 - 1. Costs of studies, surveys, plans and specifications;
 - 2. Professional service costs, including, but not limited to, architectural, engineering, legal, marketing, financial, planning or special services. Except for the reasonable costs incurred by the Commission established in Section 99.820, R.S.Mo., for the administration of Sections 99.800 to 99.865, R.S.Mo., such costs shall be allowed only as an initial expense which, to be recoverable, shall be included in the costs of the Plan or a Redevelopment Project;
 - 3. Property assembly costs, including but not limited to, acquisition of land and other property, real or personal, or rights or interests therein, demolition of buildings, and the clearing and grading of land;
 - 4. Costs of rehabilitation, reconstruction, repair or remodeling of existing

buildings and fixtures;

- 5. Costs of construction of public works or improvements;
- 6. Financing costs, including, but not limited to all necessary and incidental expenses related to the issuance of Obligations, and which may include payment of interest on any Obligations issued hereunder accruing during the estimated period of construction of any Redevelopment Project for which such Obligations are issued and for not more than eighteen months thereafter, and including reasonable reserves related thereto;
- 7. All or a portion of a Taxing District's Capital Costs resulting from a Redevelopment Project necessarily incurred or to be incurred in furtherance of the objectives of the Plan and Redevelopment Project, to the extent the City by written agreement accepts and approves such costs;
- 8. Relocation costs to the extent that the City determines that relocation costs shall be paid or are required to be paid by federal or state law; and
- 9. PILOTS.
- BB. "Reimbursable Project Costs," those Redevelopment Project Costs eligible for payment or reimbursement from TIF Revenues, proceeds from Obligations or other public sources, as identified in Exhibit 4 or elsewhere in this Plan.
- CC. "Special Allocation Fund," the fund maintained by the City, which contains at least two (2) separate segregated accounts for the Plan, maintained by the treasurer of the City into which PILOTS are deposited in one account and 50% of EATS are deposited in the other account.
- DD. "State," the State of Missouri.
- EE. "Tax Increment Financing," tax increment allocation financing as provided pursuant to the Act.
- FF. "Taxing Districts," any political subdivision of Missouri with the power to levy taxes within the Redevelopment Area.
- GG. "Taxing Jurisdiction Capital Costs," those costs of Taxing Districts for capital improvements that are found by the City by Ordinance to be necessary and directly result from a Redevelopment Project.
- HH. "TDD," a transportation development district to be created in accordance with the TDD Act, the boundaries of which include property within the Redevelopment Area.
- II. "TDD Act," the Missouri Transportation Development District Act, Sections

4

238.200 to 238.280, R.S.Mo.

- JJ. "TDD Revenue," any revenue generated within the TDD received by, or on behalf of, a TDD from any funding method authorized by the TDD Act.
- KK. "TIF Revenue," the revenue from 50% of PILOTS and 50% of EATS.

II. <u>TAX INCREMENT FINANCING</u>

This Plan is adopted pursuant to the Act, which enables the City to finance Redevelopment Project Costs with certain incremental tax revenue. All capitalized terms not otherwise defined in this Plan shall have the respective meanings ascribed to them under Section I herein. The word "Exhibit" refers to exhibits attached to this Plan.

III. GENERAL DESCRIPTION OF PLAN AND PROJECT

- A. <u>Redevelopment Area</u>. This Plan provides for the redevelopment of property within the City, in Jackson County, Missouri. The Redevelopment Area consists of approximately 16 acres of property plus adjacent street right of way located south of East 23rd Street S and West of Route 291, as legally described in <u>Exhibit 1</u> and as depicted in <u>Exhibit 2</u>. The Redevelopment Area includes one Redevelopment Project Area, which is legally described in <u>Exhibit 1</u> and depicted in <u>Exhibit 2</u>.
- B. <u>Redevelopment Plan</u>.

The Redevelopment Plan proposes to remodel and/or tear down portions of the blighted buildings described in the Blight Study and redevelop the Redevelopment Area into a remodeled and newly constructed grocery-anchored shopping center development. The redevelopment will occur through remodeling of a portion of the existing improvements, demolition of a portion of the existing improvements, and construction of new commercial uses such as retail, restaurants and other uses in the Redevelopment Area.

- C. <u>Redevelopment Project</u>. This Plan proposes to redevelop the Redevelopment Area and remediate its Blighting Factors by constructing the following Redevelopment Project:
 - 1. Demolition of a portion of existing improvements within the Redevelopment Project Area, development of new commercial uses including new outlot buildings, and remodeling of the existing improvements which may include but not be limited to such uses as retail, restaurants and other commercial uses.
 - 2. Construction within and nearby the Redevelopment Area of all support facilities such as signage, lighting, parking lots, curbed islands, landscaping, drainage, storm water management, street improvements, utilities and site

improvements essential to the preparation of the Redevelopment Area for use in accordance with this Redevelopment Plan.

- 3. Funding of a portion of the 23rd Street Corridor Project, which may consist of but not be limited to construction of new sidewalks and ramps, island removal and reconstruction, signal upgrades, and landscaping and streetscape on both sides of 23rd Street between Lee's Summit Road and Speck Road.
- 4. The Redevelopment Project Area is legally described in <u>Exhibit 1</u> and as depicted in <u>Exhibit 2</u>.

The estimated redevelopment schedule for commencement and completion of the Redevelopment Project is set forth in <u>Exhibit 10</u>.

- D. <u>Redevelopment Plan Objectives</u>. The general objectives of the Plan are:
 - 1. To eliminate the Blighting Factors and to eliminate and prevent the recurrence thereof for the betterment of the Redevelopment Area and the community at large;
 - 2. To enhance the tax base of the City and the other Taxing Districts, and encourage private investment in the surrounding area;
 - 3. To increase employment opportunities;
 - 4. To stimulate construction and development, protect existing tax revenues and generate new tax revenues, including, but not limited to, real estate tax revenues, sales tax revenues, personal property tax revenues, and utility tax revenues, all of which would not occur without the adoption of this Plan;
 - 5. To improve infrastructure to allow for this development;
 - 6. To assist in the repayment of Obligations that may be issued to finance Reimbursable Project Costs.
 - 7. To revitalize and increase the economic viability of this region of the City by preventing the decline of the area and strengthening the area as a retail destination; and
 - 8. To implement the objectives identified in the City's Economic Development Policy.

Specific objectives of this Plan are set forth in Exhibit 3.

E. <u>Requests for Proposals</u>. Pursuant to Section 99.820.1.(3) RSMo, the Commission published a notice on April 7, 2023 to request proposals. The Commission shall make

public disclosure of all bids and proposals received for the redevelopment of the Redevelopment Area. Such request for proposals shall provide reasonable opportunity for any person to submit alternative proposals or bids. One or more developers may be selected by the Governing Body to implement this Plan.

IV. <u>FINANCING</u>

This Plan proposes to make available, fifty percent (50%) of PILOTS, and subject to constitutional and statutory limitations, fifty percent (50%) of EATS (including TDD Revenue and CID EATS Revenue), generated in the Redevelopment Project Area to reimburse or pay Reimbursable Project Costs as they are collected or to retire bonds or other Obligations which may be issued, the proceeds of which will be used to reimburse or pay Reimbursable Project Costs. In addition, the remaining fifty percent (50%) of TDD Revenue and CID Revenue generated from the respective district's sales taxes (also sometimes referred to in the exhibits and cost-benefit analysis as 'Non-EATS'), and one hundred percent (100%) of the CID Special Assessment, shall be available to reimburse or pay Reimbursable Project Costs.

A. <u>Estimated Redevelopment Project Costs and Anticipated Sources of Funds</u>. The total cost to implement the Redevelopment Plan is projected to be approximately \$36 million as estimated in detail on <u>Exhibit 4</u>, plus financing costs. The Plan proposes that \$12 million in net Reimbursable Project Costs be reimbursable from TIF Revenue generated by the Redevelopment Project Area, TDD Revenue, and CID Revenue (or reimbursable from the proceeds of Obligations which are serviced by such revenue), as detailed on <u>Exhibit 5</u>. The remaining amounts will be financed through a combination of developer private capital and third-party private capital.

The amount estimated for Reimbursable Project Costs described above are net proceeds available to fund project costs. The required gross payments or reimbursements to Redeveloper, the City, or other parties as payment for Reimbursable Projects Costs, will be larger due to the costs of interest to be incurred with respect to the funding of Reimbursable Project Costs. Interest expense incurred to fund Reimbursable Project Costs shall be a Reimbursable Project Cost.

Anticipated and estimated sources and available amounts of funds to pay Redevelopment Project Costs are shown on <u>Exhibit 5</u>. A letter of commitment to finance the Redevelopment Project Costs is attached as <u>Exhibit 7</u>.

B. <u>Payments in Lieu of Taxes</u>. The anticipated PILOTS available to pay Reimbursable Project Costs under this Redevelopment Plan are limited to fifty percent (50%) of the PILOTS (the "PILOTS Reimbursement Portion"). Any PILOTS that exceed the PILOTS Reimbursement Portion shall be declared surplus by the City and made available for distribution to the various Taxing Districts located wholly or partially within the Redevelopment Area in accordance with the Act. Calculations of expected proceeds of the PILOTS Reimbursement Portion are based on current real property assessment formulas and current and anticipated real property tax rates, both of which are subject to change due to many factors, including reassessment, the effects of real property classification for real property tax purposes, and the rollback in tax levies resulting from reassessment or classification. The estimated PILOTS Reimbursement Portion generated within the Redevelopment Area over the duration of the Plan is shown in the cost-benefit analysis, and is proposed under this Plan to be made available for funding or reimbursement of Reimbursable Project Costs or the retirement of Obligations issued to fund Reimbursable Project Costs.

C. <u>Economic Activity Taxes</u>. Fifty percent (50%) of EATS (including TDD Revenue and CID EATS Revenue) over the duration of the Plan are proposed under this Plan to be made available for funding or reimbursement of Reimbursable Project Costs or the retirement of Obligations issued to fund Reimbursable Project Costs.

When the Project Improvements and the Redevelopment Project have been completed and upon commencement of full operations, the total incremental increase in annual sales in the Redevelopment Area is estimated to be approximately \$13 million. The estimated projections of the increase in sales by year are shown in the cost-benefit analysis, as are the fifty percent (50%) of the resulting EATS (with the CID EATS Revenue and TDD Revenue projected separately) available to pay or reimburse Reimbursable Project Costs or retire Obligations issued to fund Reimbursable Project Costs. The remaining fifty percent (50%) of TDD Revenue and CID EATS Revenue generated from the respective district's sales taxes (also sometimes referred to in the exhibits and cost-benefit analysis as 'Non-EATS'), and one hundred percent (100%) of the CID Special Assessment, shall be available to reimburse or pay Reimbursable Project Costs.

D. <u>TDD and CID Revenue</u>. It is the intent of this Plan, unless otherwise agreed to by the City and Redeveloper that the Redeveloper will pursue creation of one or more CID(s) whose boundaries will at least include the Redevelopment Project Area and may include other adjacent properties, and which CID will authorize the imposition of a CID Sales Tax of up to one percent (1.0%) on retail sales occurring within the CID boundaries and a CID Special Assessment of up to \$0.50 per square foot of gross leasable area of each commercial building within the boundaries of the CID, thereby generating CID Revenue. Additionally, it is the intent of this Plan, unless otherwise agreed to by the City and Redeveloper that the Redeveloper will pursue creation of one or more TDD(s) whose boundaries will at least include the Redevelopment Project Area and may include other adjacent properties, and which TDD will authorize the imposition of a TDD Sales Tax of up to one percent (1.0%) on retail sales occurring within the TDD boundaries, thereby generating TDD Revenue.

CID Sales Tax Revenue and CID Special Assessments over a twenty-seven (27)

year duration of the CID and TDD Revenue over a thirty (30) year duration of the TDD are shown in the cost-benefit analysis. The CID Revenue and TDD Revenue are proposed under this Plan to be made available, upon annual appropriation as applicable, for funding or reimbursement of Reimbursable Project Costs or the retirement of Obligations issued to fund Reimbursable Project Costs.

The City will not approve or support the use of the CID Revenue or TDD Revenue for any purpose other than the funding or reimbursement of CID or TDD costs and expenses or Reimbursable Project Costs as set forth in this Plan without the agreement of the Redeveloper, subject to the terms of the Redevelopment Agreement.

- E. <u>Chapter 100.</u> It is anticipated that a plan for an industrial development project pursuant to the provisions of Sections 100.010 to 100.200 of the Revised Statutes of Missouri, as amended, and Article VI, Section 27(b) of the Missouri Constitution, as amended (the "Chapter 100 Plan") will be approved for some or all of the property in the Redevelopment Area. Pursuant to the Chapter 100 Plan, the Redevelopment Project Area will be owned by the City during the period in which construction activity will be performed. As a result of such ownership by the city, all construction materials incorporated into the Redevelopment Project will be exempt from state and local sales taxes. It is the Redeveloper's intent that the applicable Chapter 100 bonds issued pursuant to the Chapter 100 Plan will be redeemed as soon as construction is completed. During the construction period a payment in lieu of taxes will be made under the Chapter 100 documents at an amount equal to 100% of the taxes that would be due based upon the tax year value before the Chapter 100 closing.
- F. <u>Anticipated Type and Terms of Obligations</u>. The total revenue generated by the projects in the form of TIF Revenue, TDD Revenue, and CID Revenue will be available to fund Reimbursable Project Costs or to retire Obligations issued to fund Reimbursable Project Costs in the amount up to \$12 million, plus the costs of financing and interest.

The City will not itself issue bonds or other Obligations to finance Reimbursable Project Costs. The City acknowledges that Redeveloper may work with an issuer other than the City to issue bonds or other Obligations, at an interest rate determined by the issuer and Redeveloper, in an amount which may be serviced by TIF Revenue, TDD Revenue, and CID Revenue, to finance all or a portion of Reimbursable Project Costs; however, the City shall undertake no payment obligations other than to transfer TIF Revenue, TDD Revenue and CID Revenue generated within the Redevelopment Area as and when received by the City in connection with any bonds or other Obligations issued in conjunction with this Plan. If issued, the cost of issuing such Obligations, and the interest on such Obligations, shall be an additional Reimbursable Project Cost. Obligations may be sold in one or more series in order to implement this Plan. Any Obligations payable solely from TIF Revenue shall be retired no later than twenty-three (23) years after the adoption of the Ordinance adopting Tax Increment Financing for the Redevelopment Project which supports such Obligations; provided, however, that any Obligations funded wholly or in part by CID Revenue and TDD Revenue, may have a term longer than twenty-three (23) years. No Redevelopment Project may be approved by Ordinance adopted more than ten (10) years from the adoption of the Ordinance approving the Redevelopment Plan under which this Redevelopment Project is authorized.

If Obligations are not issued, this Plan proposes that such TIF Revenue, TDD Revenue, and CID Revenue, as are periodically collected be pledged to reimburse or pay for Reimbursable Project Costs on a "pay as you go" basis in whatever amounts such periodically collected amounts allow. It is anticipated that sufficient TIF Revenue, TDD Revenue and CID Revenue will be generated to fund net Reimbursable Project Costs and the costs of financing and interest. Increases in sales revenue projections, sales tax levies, real property assessed values or levies may shorten the term.

All TIF Revenue, TDD Revenue and CID Revenue shall be applied to retire Obligations or to reimburse or pay for Reimbursable Project Costs prior to any portion of such monies being declared as surplus.

- G. <u>Evidence of Commitments to Finance</u>. Any proposal submitted by a developer to implement this Plan shall include evidence of commitments to finance the Redevelopment Project Costs except those paid by TIF Revenue, CID Revenue, and TDD Revenue. Such financing commitment(s) submitted by the selected Redeveloper shall be a part of this Plan and be attached hereto as <u>Exhibit 7</u> prior to approval of the Plan by the Governing Body.
- H. <u>Administrative Expenses</u>. The City has determined that certain planning and special services expenses of the City ("Administrative Expenses") are reasonable and necessary for the implementation of this Plan and are incidental costs to this Plan. These Administrative Expenses will be recovered by the City by collecting up to 2.0% of the TIF Revenue paid into the Special Allocation Fund during the first full calendar year of collections and annually thereafter up to the greater of \$5,000 or 1.0% of the TIF Revenue paid into the Special Allocation Fund. Also payable from the amounts described above are the incidental costs incurred and invoiced by the County.

V. MOST RECENT EQUALIZED ASSESSED VALUATION

The total initial equalized assessed valuation of the Redevelopment Area according to current records at the County Assessor's Office is approximately \$1,934,400.

The existing assessed value of a Redevelopment Project Area will be determined in accordance with the Act when an Ordinance approving a Redevelopment Project Area is approved, and such assessed value shall become the certified "Total Initial Equalized Assessed Value." PILOTS measured by subsequent increases in real property tax revenue which would have resulted from increased valuation had Tax Increment Financing not been adopted will be segregated from taxes resulting from the Total Initial Equalized Assessed Value, and deposited in the Special Allocation Fund earmarked for payment of Reimbursable Project Costs.

VI. ESTIMATED EQUALIZED ASSESSED VALUATION AFTER REDEVELOPMENT

When the Project Improvements and the Redevelopment Project have been completed, the total assessed valuation of the Redevelopment Project Area will be determined. Should the Redevelopment Project build out in accordance with development plans as provided as part of this Plan, the future equalized assessed value for the Redevelopment Project is estimated to be approximately \$3.8 million. Therefore, the future increase in equalized assessed value for the Redevelopment Project due to the redevelopment is estimated to total approximately \$1.9 million. Detailed calculations showing the projected increase in annual assessed valuation and the resulting PILOTS Reimbursement Portion available to fund or reimburse Reimbursable Project Costs or retire Obligations issued to fund Reimbursable Project Costs are shown in the cost-benefit analysis.

VII. <u>GENERAL LAND USE & DESIGN CRITERIA</u>

The Redevelopment Project shall be subject to the applicable provisions of the City's Zoning Ordinance as well as other codes and ordinances as may be amended from time to time. The Redevelopment Project supports the land use and economic development goals contained in the Imagine Independence 2040 – A Community Vision Comprehensive Plan (the "Comprehensive Plan"), which describes the land use for the area including the Redevelopment Area as commercial which may include retail, restaurants, office, personal services and residential uses. The general land use within the Redevelopment Area is now and will continue after redevelopment to be retail and other commercial uses.

VIII. PROVISIONS FOR AMENDING THE PLAN

This Plan and Redevelopment Project may be amended pursuant to the provisions of the Act.

IX. <u>REQUIRED STATUTORY FINDINGS</u>

A. <u>Existing Conditions in Redevelopment Area</u>.

1. <u>Blighting Factors</u>.

A redevelopment area must be found to be either a blighted area, a conservation area, or an economic development area in order to qualify for Tax Increment Financing. The Blight Study concluded that the Redevelopment Area was a "blighted area" under the Act.

2. <u>Determination of Blight – Affidavit</u>.

<u>Exhibit 9</u> is a signed affidavit attesting that the provisions of Section 99.810.1(1), R.S.Mo. have been met, including that: [Conform with Blight finding in Blight Study when available] [(i) based on the Blight Study, the Redevelopment Area is a Blighted Area; (ii) the Redevelopment Area has been allowed to deteriorate and has not been subject to growth and development through investment by private enterprise and would not reasonably be anticipated to be developed without the adoption of Tax Increment Financing; (iii) the cost of curing the existing conditions and construction of improvements pursuant to the Plan are not economically viable if fully born by a Redeveloper; and (iv) that the cost-benefit analysis showing the economic impact of the Plan on each Taxing District shows: (x) the estimated returns on investment to a Redeveloper with and without Tax Increment Financing, and (y) that the Plan projects are not economically viable to a Redeveloper without such assistance.]

B. <u>Expectations for Development</u>. The Redevelopment Area has not been subject to recent growth and development by private enterprise and would not reasonably be anticipated to be redeveloped without the adoption of the Plan. The extraordinary costs associated with curing the Blighting Factors make the redevelopment of this property not economically viable if fully borne by the Redeveloper. Providing Tax Increment Financing assistance for this project allows the Redeveloper to remediate this blight.

As currently proposed in this Plan, the Redevelopment Project has a projected return on investment of 0.53% without Tax Increment Financing and 10.20% with Tax Increment Financing and the other public sources of revenue set forth in this Plan, supporting the conclusion that redevelopment in accordance with this Plan would not occur without Tax Increment Financing. This is more fully described in the cost-benefit analysis.

- C. <u>Conforms to Comprehensive Plan of City</u>. The Plan is consistent with and conforms to the City Comprehensive Plan.
- D. <u>Date to Adopt Redevelopment Project</u>. In no event shall any Ordinance approving a Redevelopment Project Area be adopted later than ten (10) years from the adoption of the Ordinance approving this Plan.
- E. <u>Date to Complete Redevelopment</u>. The redevelopment of the Redevelopment Area is projected to be completed by 2026. The estimated redevelopment schedule is set forth in <u>Exhibit 10</u>.
- F. <u>Date to Retire Obligations</u>. The completion of each Redevelopment Project within a Redevelopment Project Area and retirement of Obligations, if any, payable solely from TIF Revenues, incurred to finance Reimbursable Project Costs is projected to

occur no later than twenty-three (23) years from the adoption of the Ordinance approving each such Redevelopment Project Area; provided, however, that any Obligations funded in whole or in part by CID Revenue and TDD Revenue may have a term longer than twenty-three (23) years.

- G. <u>Land Acquisition</u>. The Redeveloper has acquired the property within the Redevelopment Area. It is not anticipated that any property in the Redevelopment Area will need to be acquired by eminent domain. The Redeveloper will not request for the City to use eminent domain to acquire any private property for private use. In any event, no property for a Redevelopment Project Area shall be acquired by eminent domain later than five (5) years from the adoption of any Ordinance approving any Redevelopment Project Area.
- H. <u>Relocation Assistance Plan For Businesses & Residences</u>. For the relocation of all eligible displaced occupants and businesses, if any, in the Redevelopment Area, the Redeveloper will adhere to the Relocation Assistance Plan detailed in <u>Exhibit 8</u>.
- I. <u>Cost-Benefit Analysis</u>. A cost-benefit analysis has been prepared for the Plan. This analysis and other evidence submitted to the Commission: (i) show the economic impact of the Plan on every affected Taxing District which is at least partially within the boundaries of the Redevelopment Area; (ii) show the impact on the economy if the Redevelopment Project is not built and if the Redevelopment Project is completed pursuant to the Plan; (iii) include a fiscal impact study on every affected political subdivision; and (iv) include sufficient information for the Commission to evaluate whether the Redevelopment Project as proposed is financially feasible.

The cost-benefit analysis shows that, over a twenty-three (23) year period the Taxing Districts, which levy taxes within the Redevelopment Area will enjoy a significant increase in tax revenues resulting from increases to real property values and sales tax revenues. These additional tax revenues will allow these districts to provide additional services and better serve their constituents.

Further, it is estimated that the Redevelopment Project Area will create new full and part-time jobs resulting in higher employment in the City and creating the residual positive impacts associated with new jobs. Additionally, the community will benefit from the Plan's removal of Blighting Factors which presently afflict the Redevelopment Area.

J. <u>Gambling Establishment</u>. The Plan does not include the initial development or redevelopment of any Gambling Establishment.

[Remainder of this page left intentionally blank. Plan Exhibits immediately follow]

<u>EXHIBIT 1</u>

LEGAL DESCRIPTION OF REDEVELOPMENT AREA AND REDEVELOPMENT PROJECT AREA

See Following Pages

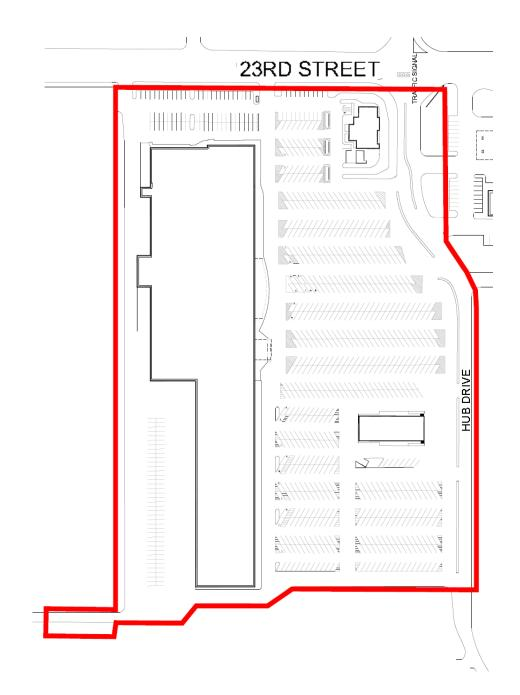
REDEVELOPMENT AREA AND REDEVELOPMENT PROJECT AREA LEGAL DESCRIPTION

A tract of land being part of LOT 46, "TWIN TRAILS" and part of LOTS 2, 3 and 4, "ESGAR'S ACRES", both subdivisions in Independence, Jackson County, Missouri and part of the North 1/2 of the Southwest 1/4 of Section 7, Township 49 North, Range 31 West, more particularly described as follows:

Beginning at a point on the East line of LOT 5, of said "TWIN TRAILS", said point being on the South right-of-way line of 23rd Street; thence South 87 degrees 43 minutes 04 seconds East (deed North 89 degrees 59 minutes 38 seconds East), along said South right-of-way of 23rd Street, 45.00 feet from the centerline thereof, a distance of 674.36 feet to a point 93.00 feet East of the West line of the Northeast 1/4 of the Southwest 1/4 of said Section 7: thence South 02 degrees 07 minutes 36 seconds West, (deed South 0 degrees 07 minutes 12 seconds East), parallel with said West line, a distance of 397.99 feet (deed 398.95 feet); thence South 87 degrees 43 minutes 04 seconds East, (deed North 89 degrees 59 minutes 38 seconds East), a distance of 71.33 feet (deed 70.84 feet); thence South 02 degrees 07 minutes 36 seconds West (deed South 0 degrees 06 minutes 14 seconds East), a distance of 616.40 feet (deed 615.44 feet) to a point; thence North 88 degrees 14 minutes 06 seconds West, (deed South 89 degrees 24 minutes 54 seconds West, a distance of 380.82 feet (deed 381.02 feet); thence South 55 degrees 50 minutes 03 seconds West (deed South 53 degrees 29 minutes 03 seconds West), a distance of 60.91 feet; thence North 88 degrees 04 minutes 46 seconds West (deed South 89 degrees 34 minutes 14 seconds West), a distance of 144.65 feet (deed 144.68 feet); thence South 40 degrees 11 minutes 12 seconds West (deed South 37 degrees 50 minutes 12 seconds West), a distance of 46.73 feet; thence North 87 degrees 45 minutes 53 seconds West (deed South 89 degrees 53 minutes 07 seconds West), a distance of 135.20 feet (deed 135.22 feet) to a point on the East line of LOT 46 of above said "TWIN TRAILS"; thence South 01 degree 45 minutes 09 seconds West (deed South 0 degrees 27 minutes 09 seconds East) along said East line, a distance of 28.34 feet to the Southeast corner of above said LOT 46; thence North 87 degrees 58 minutes 02 seconds West (deed South 89 degrees 56 minutes 15 seconds West) along the South line of above said LOT 46, a distance of 142.77 feet to the Southwest corner of said LOT 46; thence North 01 degree 45 minutes 09 seconds East (deed North 0 degrees 27 minutes 09 seconds West) along the West line of LOT 46, a distance of 55.22 feet; thence South 87 degrees 58 minutes 02 seconds East (deed North 88 degrees 11 minutes 41 seconds East), a distance of 142.77 feet (deed 142.81 feet) to the East line of above said LOT 46; thence North 01 degree 45 minutes 09 seconds East (deed North 0 degrees 27 minutes 09 seconds West) along the East line of LOTS 5 through 13 and part of LOT 46 of above said "TWIN TRAILS", a distance of 1065.07 feet to the point of beginning.

TOGETHER WITH all of the public street known as Hub Drive east of and adjacent to the foregoing parcel.

MAP OF THE REDEVELOPMENT AREA AND REDEVELOPMENT PROJECT AREA



SPECIFIC OBJECTIVES OF REDEVELOPMENT PLAN

- 1. To cure the Blighting Factors identified in the Blight Study, by *inter alia*, constructing the Redevelopment Project described in Section III.C of the Plan.
- 2. To install, repair, construct, reconstruct and relocate access drives, utilities, sidewalk improvements, curbed islands, and parking lots and other surface improvements essential to the preparation of the Redevelopment Area and in order to better organize pedestrian and vehicular traffic flow.
- 3. To renovate, rehabilitate, or construct any structure or building;
- 4. To upgrade and refurbish utilities, and other infrastructure facilities serving the Redevelopment Area including, but not limited to, constructing improvements related to:
 - a) storm water,
 - b) sanitary sewer,
 - c) water lines,
 - d) gas and electric utilities,
 - e) signage,
 - f) site lighting and building lighting, and
 - g) new landscaped areas,
- 5. To enhance the tax base by inducing development of the Redevelopment Area to its highest and best use, benefit Taxing Districts and encourage private investment in surrounding areas.
- 6. To promote the health, safety, order, convenience, prosperity and the general welfare, as well as efficiency and economy in the process of development.
- 7. To provide development/business opportunities in the Redevelopment Area and surrounding areas.
- 8. To stimulate employment including construction employment opportunities and increased demand for secondary and support services for the surrounding area.
- 9. To stimulate development which would not occur without Tax Increment Financing assistance.
- 10. To retain and encourage new national, regional and local retail tenants to locate within the Redevelopment Area.

ESTIMATED REDEVELOPMENT PROJECT COSTS

See Following Page

Exhibit 4 Estimated Redevelopment Costs

Development Costs	Tota	Total Project Costs		
Acquisition Cost	\$	11,300,000		
Building Construction	\$	5,242,843		
Tenant Improvements & FFE	\$	11,603,480		
Site Construction	\$	2,782,192		
23rd Street Corridor Project Contribution	\$	1,000,000		
Professional Services (Eng/Arch/Legal/Consult/Other)	\$	1,950,058		
Commissions & Marketing	\$	650,000		
Development Costs	\$	725,000		
Contingency	\$	1,684,786		
Total Development Costs	\$	36,938,360		

Less: Ch. 100 Sales Tax Exemption on Materials	\$ 807,223
Less: City Fee Waivers	\$ 50,000
Net Development Costs	\$ 36,081,137

Notes:

(1) The development costs set forth in this Exhibit are reasonable best estimates at the time of approval of this Plan and it is agreed to and understood that such estimates are subject to change as part of the development process. The use of public revenues to pay or reimburse such costs may be applied to any one or all of the stated line items, irrespective of the costs set forth in this exhibit, up to the maximum net reimbursable amount of \$12 million; with \$1 million being available to the 23rd Street Corridor Project and the remaining \$11 million available for the remainder of the development costs subject only to this Tax Increment Financing Plan (2) Any amounts paid to the City, except for \$1 million to the 23rd Street Corridor Project, for payment or reimbursement of its professional fees and other charges of any kind related to these projects are deemed Reimbursable Project Costs in addition to any cap established for the project.

SOURCES AND USES OF FUNDS

See Following Page

A. USES OF FUNDS FOR ALL ESTIMATED REDEVELOPMENT COSTS

	GRAND TOTAL USES OF FUNDS		
1	Estimated Redevelopment Project Costs		
	(See Redevelopment Project Cost Budget)	\$ 36,938,360	
2	Estimated cost savings to Redeveloper and		
	from sales tax exemptions pursuant to Ch. 1	\$ (807,223)	100% of TOTAL
3	Estimated cost savings to Redeveloper and Others from		COSTS
	City Fee Waivers	\$ (50,000)	
4	Estimated Total	\$ 36,081,137	

B. SOURCES OF FUNDS FOR ALL ESTIMATED REDEVELOPMENT COSTS

LESS THAN 7%	REDIRECTED TAXES		
IN	1 Estimated amount available from		7%
REDIRECTED	the issuance of Bonds and revenues from TIF Revenues		of TOTAL
TAXES	(excluding CID & TDD EATS)	\$ 2,645,044	SOURCES

	CID / TD	D ADD-ONS		
2 ATER THAN 93% IN ADD-ONS	Estimated amount available from the issuance of Bonds and revenues from CID Revenues CID Sales Tax (EATs & Non-EATs) CID Special Assessment Total Estimated amount available from the issuance of Bonds and revenues from	\$4,173,023 <u>\$733,788</u> \$4,906,811	\$ 4,906,811	26% of TOTAL SOURCES
& PRIVATE VESTMENT	TDD Revenues TDD Sales Tax (EATs & Non-EATs) Total	<u>\$4,448,145</u> \$4,448,145	\$ 4,448,145	
E-	PRIVATE	INVESTMENT	 	
4	Estimated Private Investment by Redeveloper and O		\$ 24,081,137	67% of TOTAL SOURCES
Г	GRAM	ND TOTAL	 	
	Estimated Total		 	

C. BONDS

This Plan anticipates the issuance of bonds.

Notes:

 (1) This Sources of Funds is an estimate of the sources of funds to implement the Project. The amount set forth in the TIF, CID, and TDD cost categories are not caps or limitations on the reimbursement of costs from such source. Any such limitation on reimbursement shall only be subject to statutory
 (2) Amounts set forth in the estimated row of TIF Revenue, CID Sales Tax, CID Special Assessment, and TDD Sales Tax totaling \$12 million are net reimbursable project cost reimbursements, net of interest or financing costs.

EXISTING CONDITIONS STUDY (BLIGHT STUDY)

See Following Pages

Hub Drive Redevelopment Area

Blight Study

T-L HUB, LLC Independence, Missouri February 13, 2023



Hub Drive Redevelopment Area

Blight Study

T-L HUB, LLC Independence, Missouri February 13, 2023

Table of Contents

Section I:	Introduction Definitions Study Methodology Previous Blight Determinations Legal Description Ownership Boundary Map
Section II:	Study Area Overview Location & Access Land Area Topography Utilities Zoning Environmental Real Estate Taxes Existing Improvements Billboards Clendale Neighborhood Location & Access Neighborhood Demographics Population & Household Income Unemployment
Section III:	Determination of Blight Study Conditions RSMo. 99.805(1)
Appendices Appendix A: Appendix B: Appendix C: Appendix D:	Property Ownership & Legal Descriptions Property Valuation & Taxes Summary of Properties & Blighting Factors Present Certification / Assumptions & Limiting Conditions / Qualifications

Section I

Introduction

The purpose of this analysis is to determine if certain commercial properties located on the east and west side of Hub Drive between E. 23rd Street S and E. 25th Street S in Independence, Missouri (as further described herein, the "Study Area") qualify as a "blighted area" according to the Community Improvement District Act – Sections 67.1401 to 67.1571 R.S.Mo. (the "CID Act"), and the Real Property Tax Increment Allocation Redevelopment Act – Sections 99.800 to 99.865 R.S.Mo. (the "TIF Act").

The consultant who prepared this Blight Study, Patrick Sterrett of Sterrett Urban, is an urban planner who earned a Master of Urban Planning from the University of Kansas and is certified by the American Institute of Certified Planners. Additional qualifications of Mr. Sterrett are included in Appendix D.

The consultant visited the Study Area in February 2023. The effective date of this study is February 13, 2023, the date of inspection.

The Study Area lies within the Glendale Neighborhood and is generally bounded by E. 23rd Street S on the north, the east right of way of Hub Drive on the east, E. 25th Street S and its easterly extension on the south, and the eastern property line of those properties fronting S. Ellison Way on the west, all in Independence, Jackson County, Missouri. The Study Area is depicted in the map included on the following pages. The Study Area encompasses three (3) property parcels of approximately 16 acres of property plus adjacent Hub Drive right of way.

Definitions

Tax Increment Financing

Tax Increment Financing ("TIF") is a financing/development tool that allows for new increments of tax revenues resulting from a specified redevelopment above past taxes on the property (payments in lieu of taxes, or "PILOTS") to be used to pay for approved project-related costs, infrastructure and capital improvements. Projects using TIF must have plans approved by both the Tax Increment Financing Commission ("TIFC") of the City of Independence, Missouri and the City of Independence, Missouri City Council ("City"). Missouri Statute requires that TIF projects be only redevelopment projects which would not reasonably be expected to develop without the assistance of TIF (often referred to as "but for").

In order for the City to implement a tax increment financing plan pursuant to the TIF Act, the City must determine by ordinance that the redevelopment area described by the applicable TIF redevelopment plan (the "TIF Plan") qualifies under the TIF Act as: 1) a blighted area; 2) a conservation area; or 3) an economic development area; and that such redevelopment area has not been subject to growth and development through investment by private enterprise and would not reasonably be anticipated to be developed without the adoption of the TIF Plan.

RSMo. 99.805 provides the following definitions for a blighted area, conservation area, or economic area:

"Blighted area", an area which, by reason of the predominance of insanitary or unsafe conditions, deterioration of site improvements, or the existence of conditions which endanger life or property by fire and other causes, or any combination of such factors, retards the provision of housing accommodations or constitutes an economic or social liability or a menace to the public health, safety, or welfare in its present condition and use; (RSMo. Ch. 99.805(1)).

"Conservation area", any improved area within the boundaries of a redevelopment area located within the territorial limits of a municipality in which fifty percent or more of the structures in the area have an age of thirty-five years or more. Such an area is not yet a blighted area but is detrimental to the public health, safety, or welfare and may become a blighted area because of any one or more of the following factors: dilapidation; obsolescence; deterioration; illegal use of individual structures; presence of structures below minimum code standards; abandonment; excessive vacancies; overcrowding of structures and community facilities; lack of ventilation, light or sanitary facilities; inadequate utilities; excessive land coverage; deleterious land use or layout; depreciation of physical maintenance; and lack of community planning. A conservation area shall meet at least three of the factors provided in this subdivision for projects approved on or after January 1, 2022, in retail areas, a conservation area shall meet the dilapidation factor as one of the three factors required under this subdivision; (RSMo. Ch. 99.805(3)).

"Economic development area", any area or portion of an area located within the territorial limits of a municipality, which does not meet the requirements of subdivisions (1) and (3) of this section, and in which the governing body of the municipality finds that redevelopment will not be solely used for development of commercial businesses which unfairly compete in the local economy and is in the public interest because it will:

- (a) Discourage commerce, industry or manufacturing from moving their operations to another state; or
- (b) Result in increased employment in the municipality; or
- *(c) Result in preservation or enhancement of the tax base of the municipality;* (RSMo. Ch. 99.805(5)).

Community Improvement District

Chapter 67 of the Missouri Revised Statutes, entitled "Political Subdivisions, Miscellaneous Powers", under Sections 67.1401 to 67.1571, entitled the Community Improvement District Act, allows for the establishment of a Community Improvement District ("CID"). A CID is either a political subdivision or a nonprofit corporation and is a separate legal entity distinct and apart from the municipality or county that creates the district. The CID consists of the area in which

the improvements are to be constructed or services are to be provided and is created by petition circulated within the proposed district.

CIDs are established for the purpose of financing a wide range of public-use facilities and establishing and managing policies and public services relative to the needs of the CID. CIDs can impose special assessments, real property taxes, sales taxes, and fees. CIDs can also be combined with other funding methods to pay for additional services and improvements.

If a CID is located in a blighted area, it has additional powers and may expend its revenues or loan funds to correct blighted conditions on private property within the CID.

The CID Act states the following with regard to the additional powers conferred upon a CID located in a blighted area:

- 2. Each district which is located in a blighted area or which includes a blighted area shall have the following additional powers:
 - (1) Within its blighted area, to contract with any private property owner to demolish and remove, renovate, reconstruct, or rehabilitate any building or structure owned by such private property owner; and
 - (2) To expend its revenues or loan its revenues pursuant to a contract entered into pursuant to this subsection, provided that the governing body of the municipality has determined that the action to be taken pursuant to such contract is reasonably anticipated to remediate the blighting conditions and will serve a public purpose. (67.1461.2, RSMo.)

The CID Act provides the following definition for a blighted area, effective August 28, 2021:

"Blighted area", the same meaning defined pursuant to section 99.805; (67.1401.2(3) RSMo.)

The definition of "blighted area" within the CID Act and the TIF Act are identical.

Since these definitions are a general overview pertaining to all sites, it is important to clarify their intention as it applies to the proposed redevelopment area. According to state law, it is unnecessary for every condition of blight to be present in order to be eligible as a blighted area. Rather, an area can be qualified as a blighted area when as few as one condition is present. The conditions need not be present in each parcel but must be found in the study area as a whole. With this understanding, the Blight Study presents an overview of factors within the Study Area including a review of physical, economic, and social conditions sufficient to make a determination of a blighted area. The "Summary of Findings" provides conclusions regarding the analysis and presence of blight in key areas; however, the City will make a final determination of a blighted area for the entire Study Area.

Methodology

The purpose of this work was to analyze conditions located within the Study Area so as to determine if it qualifies as a blighted area as defined in the TIF Act and the CID Act.

The Blight Study includes a detailed analysis of site, building, and public improvement deterioration. Qualifying blight conditions throughout the Study Area were identified and analyzed on a parcel-by-parcel basis to produce a chart showing blight conditions present in the Study Area.

Data was collected from the redevelopment plan proponent to document physical blighting conditions as set out in the state statute. Pertinent Geographic Information Systems (GIS) data was obtained through Jackson County and analyzed. Additional supplemental information was obtained through various documents prepared or commissioned by the City and property owner and interviews with representatives of the property owner.

The consultant visited the Study Area in February 2023. The effective date of the study is February 13, 2023, the date of inspection.

Previous Blight Determinations

Proposed Redevelopment Area

The Study Area does not encompass any existing redevelopment plans, and has not previously been declared blighted by the City.

Legal Description

The Study Area consists of three (3) property parcels plus adjacent Hub Drive right of way. Specific legal descriptions (abbreviated) of all parcels within the Study Area and a legal description of the whole Study Area are included in Appendix A – Property Ownership & Legal Descriptions.

Ownership

The Study Area contains three (3) property parcels. All the parcels are identified by the Jackson County Assessor's office. A complete listing of the property parcels is included in Appendix A.

Boundary Map



Hub Drive Redevelopment Area – Boundary Map

Section II

Study Area Overview

Location & Access

The Study Area consists of three (3) property parcels of approximately 16 acres plus adjacent Hub Drive right of way in Independence, Jackson County, Missouri on the east and west side of Hub Drive between E. 23rd Street S and E. 25th Street S.

The Study Area has excellent regional access due to its proximity to Missouri Route 291 via E. 23rd Street S. Missouri Route 291 serves as a major arterial and commercial strip in Independence, and terminates to the north at Interstate 435 in Kansas City, Missouri near Kansas City International Airport, and to the south at an interchange with Interstate 49/U.S. 71 Highway in Harrisonville, Missouri, for a total length of about 49 miles. Along Missouri Route 291 are eight junctions with other major highways in the Missouri State Highway System, including I-49 and US 71 in Harrisonville; US 50 in Lee's Summit; I-470 in Lee's Summit; US 40 in Independence; I-70 and I-470 in Independence; US 24 in Independence; I-35 and US 69 in Liberty; and I-435 and US 169 in Kansas City.

E. 23rd Street S (Missouri Route 78), which borders the Study Area on the north, is a four-lane thoroughfare (two lanes in each direction) classified as a "highway" with a continuous center turn lane that is separated with a median approaching signalized intersections to safely accommodate turning, such as with Hub Drive. The median extends a short distance west of an access point to the Study Area to/from E. 23rd Street, which restricts primary access to the Study Area along E. 23rd Street to traffic approaching from the west. Two driveways on E. 23rd Street S permit access to the Study Area. One is a service drive located at the northwest corner of the property and the second is a primary entrance to a drive aisle adjacent to the front of the retail strip center. Its intersection with Hub Drive is signalized.

Hub Drive is a north/south, two-lane street that provides access to the Study Area from the east with five different access points through a raised median along the eastern boundary of the property within the Study Area. The street widens to three lanes at E. 23rd Street S to accommodate an east-bound turn lane toward Missouri Route 291.

The Study Area is accessed from the west at the intersection of E. 25th Street S and Ellison Way in the southwest corner of the Study Area, and is not heavily trafficked. General public access to the Study Area from the south does not exist as a self-storage development adjoins the southern boundary, although the self-storage property does have secure gated access to and from the Study Area.

All streets adjacent to the Study Area are two-way streets.

Bike routes and trails do not currently exist within the Study Area and none are currently planned. A short trail does exist in Clothier Park located a short distance east of the Study Area. Pedestrian access is poor within the Study Area as the only sidewalks are those adjacent to

existing building improvements and for a short distance along E. 23rd Street S in front of the Burger King restaurant. Sidewalks do not exist anywhere along the perimeter of the Study Area. A wide concrete median, built at a height greater than sidewalk standards and with no ADA accessibility, exists along much of Hub Drive on the eastern boundary of the Study Area. Sidewalks along the building improvements within the Study Area are in poor to good condition. Most walking takes place across the surface parking lots which are generally in poor to fair condition and pose tripping hazards.

The Study Area is well-served with public transit, as the IndeBus Red Route operates on E. 23rd Street S and Hub Drive adjacent to the Study Area. Stops are located within the Study Area on E. 23rd Street S, Hub Drive, and along the sidewalk adjacent to the retail stores. The Red Route provides connections to Centerpoint Medical on 39th Street and Metropolitan Community College – Blue River on MO-78. The Red Route also connects with the Independence Transit Center which also offers a park and ride and a transfer point with each of the other five routes of IndeBus and Route No. 24 (Independence) that provides service along 24 Highway to the East Village Transit Center in Downtown Kansas City. The Red Route operates hourly between 8:00am and 6:00pm during the workweek, and hourly between 11:00am and 6:00pm on Saturday.

Land Area

There are three (3) property parcels within the Study Area. Per information obtained from the geographic information system of Jackson County, Missouri, the three parcels contain a total of approximately sixteen (16) acres, or an average of 5.33 acres per property parcel. The smallest property parcel is approximately 0.22 acres and the largest property parcel is approximately 9.14 acres.

Topography

The USGS topographic map for the Study Area indicates an area that slopes downward from west to east and from north to south. Site elevations vary from approximately 915 feet above sea level to 945 feet above sea level. The highest point in the Study Area is near the northwest corner of the Study Area and the lowest point in the Study Area is near the southwest corner of the Study Area where it adjoins Ellison Way.

According to maps from the Federal Emergency Management Agency (FEMA), no part of the Study Area is located in a 100-year or 500-year flood plain.

The Study Area is located in the Spring Branch and Crackerneck watersheds.

Easements

An evaluation of a survey of the Study Area revealed no easements or other restrictions that impair the development of the property.

Utilities

All utilities are available to the properties located within the Study Area including electricity, water, sewers and natural gas.

Zoning

The existing zoning in the Study Area is C-2 (General Commercial). The C-2 District is primarily intended to accommodate community- and region-serving retail sales and service uses.

Environmental

A Phase I Environmental Site Assessment (ESA) of the Study Area, prepared by Terracon Consultants, Inc. and dated September 24, 2021, identified three Recognized Environmental Conditions (RECs) on the property, including the following:

- Former in-ground hydraulic lifts at the Wal-Mart auto service center, and the auto service center due to the length of time in use and unknown removal efforts.
- In-ground hydraulic lifts at Firestone due to the length of time in use and age of the lifts.
- Historic waste oil UST removed from the former Wal-Mart (16611 E 23rd Street S) and LUST listing represent a REC to the site due to the lack of information on the reason for the LUST designation and related removal and remediation activities. (p. iv)

In the Phase I ESA, Terracon recommended additional investigation to evaluate subsurface conditions associated with the three RECs.

A Limited Site Investigation of the three RECs was performed by Terracon Consultants and the report was dated November 29, 2021. The analysis of samples from soil borings detected some metals (lead and arsenic) at levels below their Default Target Levels (DTLs) or less than the Jackson County Background Levels. Volatile Organic Compounds (VOCs) and Total Petroleum Hydrocarbons (TPH) Gasoline Range Organics (GRO) were not detected above laboratory reporting limits. TPH Diesel Range Organics (DRO) and Oil Range Organics (ORO) detections were less than their respective DTLs. Groundwater was not detected.

Based on the results of the Limited Site Investigation, Terracon Consultants recommended no further investigation.

The consultant is unaware of the presence of environmental liabilities in the Study Area.

Real Estate Taxes

A five-year history of the assessed values within the Study Area is included in the appendix.

The data in Appendix B is the Assessor's opinion of Market Value and the resulting assessed value for each of the properties within the Study Area. All property is supposed to be re-assessed in odd-numbered years, except that new construction (including remodeling) can be assessed in any year.

To determine assessed value the assessment ratio for commercial and industrial properties is 32% and for residential properties is 19%. The real estate levy for 2022 in the Study Area was \$7.3867 per \$100 of assessed valuation. An additional \$1.437 per \$100 is assessed on commercial and industrial property only (the Merchants and Manufacturers replacement tax). In 2022 (the most recent year in which real estate taxes have been collected), the Study Area generated \$1,934,400 in taxable assessed value, generating a total of \$170,685.65 in real estate taxes. Total assessed value within the Study Area increased by 10.3% between 2018 and 2022 despite declining by 0.5% in 2021.

Existing Improvements

The Study Area consists of three (3) property parcels containing approximately sixteen (16) acres plus adjacent Hub Drive right of way and is located near the southwest corner of E. 23rd Street S and Missouri Route 291.

The Study Area is developed with three buildings and an associated surface parking lot. The first building, a one-story grocery-anchored strip center, was constructed in 1972 and consists of approximately 151,000 square feet and is located along the western boundary of the Study Area facing east. The strip center contains retail and service uses, and tenants include Advance Auto Parts, McKeever's Price Chopper, Dollar Tree, Cosmo Prof, Fantastic Sams, Independence Family Eye Care, Belle Nail Studio, Independence License Office, Missouri State Highway Patrol, The UPS Store, and Oak Street Health. Of the 151,000 square feet in the building, 4,200 square feet, or about 2.8%, is vacant.

The second building is a Burger King restaurant located at the southwest corner of Hub Drive and E. 23rd Street S. The one-story restaurant was constructed in 1968 and was remodeled in 1990. The building consists of 2,811 square feet.

The third building is located in the east-central portion of the Study Area near Hub Drive and consists of an automotive service center, Firestone. The 1.5-story, 6,660 square foot building was constructed in 1990.

The associated surface parking lot consists of 843 parking spaces.

According to a "Property Condition Report" of the Study Area prepared by Terracon Consultants, Inc. and dated September 23, 2021, immediate repairs, capital expenditures and reserves total an estimated \$2,334,437, most of which would need to be expended within the next 2.5 years.

Glendale Neighborhood

Location & Access

The Glendale Neighborhood is generally bounded by E. 23rd Street S (Missouri Route 78) on the north; Missouri Route 291 on the east; Kansas City Southern Railroad railway on the south; and S. Lee's Summit Road on the west. The neighborhood enjoys excellent access to the regional highway system and local street network via highways Missouri Route 291, Missouri Route 78 (E. 23rd Street S) and major arterial, S. Lee's Summit Road.

Neighborhood Demographics

Population & Household Income

The following table provides population trends within a one-, three-, and five-mile radius from the approximate center of the Study Area with an address of 16611 E. 23rd Street S plus population trends for the City of Independence, Missouri.

	Population				
16611	Historic		Forecast		
E. 23 rd Street S					
Radius	2010	2020	2022	2027	
One Mile	9,471	9,532	9,416	9,438	
percent change (1 mi)		+0.6%	-1.2%	+0.2%	
change from '10 (1 mi)		+0.6%	-0.6%	-0.3%	
Three Mile	65,350	67,622	67,791	67,427	
percent change (3 mi)		+3.5%	+0.2%	-0.5%	
change from '10 (3 mi)		+3.5%	+3.7%	+3.2%	
Five Mile	142,524	150,174	150,507	150,060	
percent change (5 mi)		+5.4%	+0.2%	-0.3%	
change from '10 (5 mi)		+5.4%	+5.6%	+5.3%	
Independence	116,639	123,011	123,646	123,492	
percent change		+5.5%	+0.5%	-0.1%	
change from '10		+5.5%	+6.0%	+5.9%	

Source: ESRI; Sterrett Urban, LLC

The population figures indicate a slow rate of growth within five miles of the Study Area (0.6% - 5.4%) between 2010 and 2020 with the slowest growth occurring nearest the Study Area and the

greatest growth occurring farthest away from the Study Area. Those rates within one and three miles of the Study Area were less than the growth rate of the City of Independence, Missouri as a whole, which saw population grow at a rate of 5.3%. Population was forecasted at a decline or even slower rate of growth in 2022 (-1.2% - 0.2%) with a very slight rebound in growth nearest the Study Area in 2027 and declines between three- and five-miles of the Study Area. Overall, the area nearest the Study Area is expected to have experienced a decline in population between 2010 and 2027, while modest population growth is expected to have occurred between one and five miles of the Study Area.

The following table provides median household income trends within a one-, three-, and fivemile radius from the approximate center of the Study Area with an address of 16611 E. 23rd Street S plus median household income trends for the City of Independence, Missouri.

	Median Household Income		
16611	Forecast		
E. 23 rd Street S			
Radius	2022	2027	
One Mile	52,355	63,321	
chg. from '22 (1 mile)		+20.9%	
Three Mile	55,079	65,472	
chg. from '22 (3 mile)		+18.9%	
Five Mile	58,359	70,276	
chg. from '22 (5 mile)		+20.4%	
Independence	56,593	67,694	
chg. from '22		+19.6%	

Source: ESRI; Sterrett Urban, LLC

The median household income forecasted by ESRI for 2022 within one mile (\$52,355) or three miles (\$55,079) of the Study Area is lower than the median household income ESRI forecasts for the city of Independence (\$56,593). The median household income within one mile of the Study Area in 2027 is forecasted by ESRI to be approximately 6.5% lower than the median household income for the city as a whole, but is forecasted to have a higher rate of income growth through 2027 (20.9% compared to 19.6% for the city).

Unemployment

The most recent unemployment data for the Study Area is for the City of Independence, Missouri as a whole. The following data was provided by the Missouri Economic Research and Information Center (MERIC):

December 2022	(not seasonally adjusted))	
Labor Force	Labor Force	Labor Force	Percentage
	Employed	Unemployed	Unemployed
56,319	54,694	1,625	2.9%

Civilian Labor Force – Independence, Missouri December 2022 (not seasonally adjusted)

Source: Missouri Economic Research and Information Center (MERIC)

According to the Bureau of Labor Statistics, the preliminary unemployment rate for the Kansas City, KS/MO metropolitan area in December 2022 was 2.4%.

According to the Federal Reserve, an unemployment rate of 5.0% - 5.2% can generally be considered "full employment."

Section III

Determination of Study Area Conditions

Significant findings of the Hub Drive Redevelopment Area Blight Study are presented in the discussion which follows. These findings are based on a review of documents and reports, interviews, field surveys, and analyses conducted in February 2023. Properties and buildings, along with public improvements adjacent to the properties, were evaluated and deficiencies noted. As previously explained, the purpose of this study was to determine whether conditions as defined by the TIF Act and the CID Act in RSMo. 99.805(1) of the Missouri State Statute, as amended, exist in the Study Area.

RSMo. 99.805(1)

The principal blighting factors reported here and in line with the respective statutory definitions include: insanitary or unsafe conditions, deterioration of site improvements, and the existence of conditions which endanger life or property by fire and other causes. The Appendix section of this report includes a table exhibiting the blighting factors present at each property parcel.

Blight Defined

As presented in Section I, blight is defined as follows with respect to the TIF Act and the CID Act:

"Blighted area", an area which, by reason of the predominance of insanitary or unsafe conditions, deterioration of site improvements, or the existence of conditions which endanger life or property by fire and other causes, or any combination of such factors, retards the provision of housing accommodations or constitutes an economic or social liability or a menace to the public health, safety, or welfare in its present condition and use; (RSMo. Ch. 99.805(1)).

Several court cases provide additional direction in the consideration of blight:

- The courts have determined that it is not necessary for an area to be what commonly would be considered a "slum" in order to be blighted. Parking Systems, Inc. v. Kansas City Downtown Redevelopment Corporation, 518 S.W.2d 11, 15 (Mo. 1974)
- An otherwise viable use of a property may be considered blighted if it is an economic underutilization of the property. Crestwood Commons Redevelopment Corporation v. 66 Drive-In, Inc., 812 S.W.2d 903, 910 (MO.App.E.D. 1991).

- It is not necessary for every property within an area designated as blighted to conform to the blight definition. A preponderance of blight conditions is adequate to designate an area for redevelopment. Maryland Plaza Redevelopment Corporation v. Greenberg, 594 S.W.2d 284, 288 (MO.App.E.D. 1979).
- The courts have determined that in order to make a finding of blight for a defined redevelopment area, the total square footage of the area is to be considered and not a preponderance of the individual parcels. Allright Properties, Inc. v. Tax Increment Financing Commission of Kansas City, 240 S.W.3d 777 (MO.App.W.D. 2007).

Component 1: Insanitary or Unsafe Conditions

There are several locations within the Study Area exhibiting unsafe or insanitary conditions. The most prevalent Study Area conditions considered unsafe or insanitary include the deterioration of pedestrian walkways (sidewalks) and pavement throughout the surface parking lots and drive aisles which creates tripping hazards, and faded or nonexistent directional signage and pavement markings in the parking lots and drive aisles. Drivers routinely traverse the property in any which way they please, creating the increased possibility of vehicle/vehicle and vehicle/pedestrian conflicts.

Noncompliance with the Americans with Disabilities Act (ADA) is evident in some places and primarily includes the lack of accessible parking and nonexistent or substandard signage.

Minor instances of trash/debris and graffiti were also present in the Study Area.

As noted previously, an environmental site assessment and limited site investigation did not identify the presence of environmental liabilities.

Examples of this condition are shown below. Each of the two property parcels exhibited insanitary or unsafe conditions. Additional photographs of deteriorated pavement and sidewalks are included in *Component 2: Deterioration of Site Improvements*.



Building 1 – looking north – deterioration of sidewalk



Building 2 – looking north – deterioration of pavement and sidewalk

Component 2: Deterioration of Site Improvements

The condition of deterioration of site improvements was primarily established through field survey work and observation of exterior physical conditions within the Study Area. Building deterioration rating criteria considered included the following: primary structure (roof, walls, foundation); secondary structure (fascia/soffits, gutters/downspouts, exterior finishes, windows and doors, stairways/fire escapes); and exterior structure (mechanical equipment, loading areas, fences/walls/gates, other structures).

The most common examples of structural deterioration found in the Study Area included the deterioration of roofs as noted in the Property Condition Report cited previously (TPO EPDM, and Modified Bitumen), most of which have reached the end of their useful life and require replacement within the next one to three years. Also common is the deterioration of fascia and soffits, gutters and downspouts, and failure of finishes. The following photos are examples of structural deterioration in the Study Area.



Building 1 – looking south – failure of finishes



Building 1 – looking east – deterioration of gutter; failure of finishes



Building 1 – deterioration of downspouts, pavement; failure of finishes; unenclosed dumpsters



Building 1 – looking east – failure of finishes



Building 1 – looking east – deterioration of downspout, wall; failure of finishes




Building 1 – looking east – deterioration of wall, rust/corrosion of gas line; failure of finishes



Building 1 – looking northeast – uneven pavement; deterioration of wall



Building 1 – looking north – failure of finishes



Building 1 – looking east – deterioration of wall, gas line, downspout, pavement



Building 1 – looking north – deterioration of canopy beam and fascia



Building 1 – looking northeast – deterioration of canopy beam and fascia



Building 1 – looking north – deterioration of canopy columns, sidewalk



Building 1 – looking north – deterioration of soffit; failure of finishes



Building 1 – looking east – deterioration of soffit



Building 1 – looking west – failure of finishes



Building 1 – looking west – failure of finishes



Building 1 – looking west – failure of finishes



Building 3 – looking northeast – deterioration of fascia, siding

In addition to structural deterioration, a variety of blight conditions were observed within the Study Area related to the deterioration of the site and non-primary improvements. These conditions which negatively affect the appearance and utilization of the area, most commonly include deterioration of parking surfaces, driveways, walls, fences, equipment, and unenclosed trash dumpsters.

Examples of site deterioration problems are found throughout the Study Area, as shown in the photographs below.



South of Building 2 – looking north – deterioration of pavement



Building 1 – looking west – deterioration of pavement; burned-out vehicle



Building 3 – looking northwest – deterioration of drive aisle



Building 3 – looking west – deterioration of sign, curb, drive aisle; damaged landscaping



Near Building 1 – deterioration of curb, parking lot; poor drainage



Near Building 1 – deterioration of stormwater basin



Near Building 1 – looking northwest – deterioration of pavement, curb, signage; damaged landscaping



Near Building 1 – looking north – deterioration of drive aisle; poor drainage



Building 1 – looking southwest – deterioration of trash enclosure, parking lot pavement



Building 1 – looking south – deterioration of pavement



Near Building 1 – looking southwest – deterioration of fence



Near Building 1 – looking north – deterioration of pavement, curb



Near Building 1 – looking north – deterioration of pavement



Near Building 1 – looking west – deterioration of driveway from Ellison Way



Near Building 3 – looking north – deterioration of parking lot; poor drainage



Building 3 – looking north – deterioration of equipment



Near Building 3 – looking southeast – deterioration of trash enclosure, parking lot and island



Building 1 – looking north – deterioration of parking lot

Each of the property parcels surveyed in the Study Area exhibit deterioration of site improvements. Most of the properties that satisfied this condition did so due to the deterioration of roofing, walls, surface parking, failure of finishes, and damaged or nonexistent landscaping.

Component 3: Existence of Conditions which Endanger Life or Property by Fire and Other Causes

Fire safety and crime information pertaining to the parcels in the Study Area indicated no reported incidents within the Study Area in the past twelve months.

As noted previously no known environmental liabilities exist within the Study Area.

The existence of conditions which endanger life or property by fire and other causes were not identified within the Study Area.

Summary of Blighting Factors

The following table summarizes the three blighting factors analyzed during the inspection of property within the Study Area.

As evidenced from the table below, more than 50% of the Study Area satisfies two of the three blighting cause factors. In addition, the percentage of the Study Area that has at least one blighting factor is 98.6%. The percentage of the Study Area that exhibits a predominance of blighting factors is 98.6%.

Hub Drive Redevelopment Area Summary of Blighting Factors

Study Area	Parcels	Pct.	Area (acres)	Pct.
Total	3	100%	16	100%
Blighting Factors				
Insanitary or unsafe conditions	2	66.7%	15.7	98.6%
Deterioration of site improvements	2	66.7%	15.7	98.6%
Existence of conditions which endanger				
life or property by fire and other causes	0	0.0%	0.0	0.0%
Parcels with at least one blighting factor	2	66.7%	15.7	98.6%
Parcels with no blighting factors	1	33.3%	0.2	1.4%
Parcels with Predominance of Blighting Factors	2	66.7%	15.7	98.6%

Economic or Social Liability

The following are generally considered economic characteristics of blighted areas:

- Reduced or negligible income;
- Impaired economic value;
- Depreciated values;
- Impaired investments;
- Negligible income

The Missouri Supreme Court has determined that "the concept of urban redevelopment has gone far beyond 'slum clearance' and the concept of economic underutilization is a valid one."

As indicated in Appendix B: Property Valuation and Taxes, the assessed value of the Study Area has increased by approximately 10.29% since 2018. The biggest increase took place in 2019 when total assessed values increased by 10.83%.

Economic underutilization of the property within the Study Area is evident in the following manner:

- The Price Chopper grocery store is in a former Woolco/Wal-Mart retail space that in today's market at about 103,000 square feet is too large to stay competitive with other grocery stores.
- Right-sizing the Price Chopper to a space of about 70,000 square feet would entice the grocery store to commit to the shopping center for a longer period of time with improved lease terms for the center's owner. In addition, demolition of the northern portion of the existing space to accommodate the reduced size would create an area just south of E. 23rd Street S for additional pad sites that can take advantage of improved visibility and access to the high volume of traffic on E. 23rd Street S that will likely increase once the construction of a new QuikTrip convenience store at the southeast corner of E. 23rd Street S and Hub Drive is complete.
- Rents in the shopping center are predominantly below-average compared to other retail rents in the East Jackson County market, which has resulted in deferred maintenance and a lack of reinvestment that will help tenants attract customers. According to Newmark Zimmer's 4th Quarter 2022 Kansas City Retail Report, the average asking rent (triple net) in East Jackson County is \$15.75 per square foot for small shops; \$10.10 per square foot for big box stores; and \$11.02 per square foot for all retail. A review of the confidential rent roll for the shopping center reveals that at least 90% of all space generates rents less than the market average.

Redeveloping the Study Area will result in the ability to attract new tenants at more favorable lease terms and improve the long-term financial sustainability of the center, and increase revenues to the taxing jurisdictions.

• As noted previously, the associated surface parking area is quite large, providing 5.25 parking spaces per 1,000 square feet of building area. Additional pad sites in front of the strip retail center (Building no. 1) would help attract more customers to the shopping center and drive more traffic to the smaller stores and services south of the grocery store and the Dollar Tree. In doing so, again, the shopping center improves its long-term financial sustainability and increases revenues to the taxing jurisdictions.

The redevelopment of the area has been hindered primarily by the deterioration of site improvements that has also resulted in unsafe conditions throughout the Study Area. Addressing the deterioration and unsafe conditions is a cost that is prohibitive for a private sector developer (or property owner) to take on independently and remain competitive in the market. The Property Condition Report cited earlier estimates the need to invest more than \$2.3 million over the next four to five years, most of which would need to be done prior to securing more tenants and more favorable lease terms. Doing nothing will only result in further deterioration of building and site improvements, resulting in the potential for continued stagnation of income and property values. In order for the existing businesses to provide a safe environment for customers and employees, and to continue to grow and attract new economic activity to the Study Area and surrounding areas, some form of external financial assistance that is not currently being utilized will be required in order to make improvement of the Study Area economically feasible.

Economic underutilization – deteriorating site improvements, underutilized property, unsafe conditions, and below-market rents – in a high-traffic location on Missouri Route 291 – indicates the Study Area is blighted.

Menace to the Public Health, Safety, or Welfare

In its present condition and use, the Study Area exhibits many factors that constitute a menace to public health, safety, and welfare. The deteriorated and insanitary conditions described in this report are a threat to public health (trip hazards on sidewalks and in the parking area caused by deterioration of the sidewalks and pavement; the uneven grade of the parking area and lack of curbs and gutters leads to poor drainage, which in turn results in large puddles and potholes that can cause hydroplaning, slips and falls, and vehicle damage; standing water in the parking areas that lingers can become insanitary; and water intrusion into the buildings as a result of deteriorated roofs and walls, gutters and downspouts, and the failure of finishes, can lead to mold), and the unsafe conditions are a threat to public safety (including the above-noted trip hazards, poor drainage, and building water intrusion, plus inadequate accessible parking, damaged directional signage and faded pavement markings in the parking area). Furthermore, the overall condition of the Study Area and its underutilization diminish the public welfare with respect to the perception of this area of Independence.

Conclusion

A predominance of the components that make up the definition of blight per the TIF Act (RSMo. 99.805) and the CID Act (RSMo. 67.1401.2(3)) was present in the Hub Drive Redevelopment Area.

The dominant blighting factor is the physical deterioration of building and site improvements, most of which result in dysfunctional or unsafe conditions throughout the Study Area. The stagnant property values due to the deterioration of improvements, the underutilization of the property, and below-average rents indicates blight is present within the Hub Drive Redevelopment Area. The above combine to create economic underutilization and an inability to pay reasonable property and sales taxes and thereby the Redevelopment Area is an economic liability for Independence, Missouri, and other taxing jurisdictions.

Therefore, the consultant has determined that the Hub Drive Redevelopment Area of Independence, Missouri, as of February 13, 2023, is a "blighted area" according to the definitions provided in Missouri's Real Property Tax Increment Allocation Redevelopment Act – Sections 99.800 to 99.865 R.S.Mo., and in Missouri's Community Improvement District Act – Sections 67.1401 to 67.1571 R.S.Mo., and constitutes an economic liability and a menace to the public health, safety and welfare in its present condition and use.

Appendix A

Property Ownership & Legal Descriptions

Hub Drive Redevelopment Area Blight Study

Map No.	Site Address	Parcel ID No.	Owner	Short/Abbreviated Parcel Legal Description
1	16611 E 23RD ST S	25-430-02-49-01-4-00-000	T-L HUB LLC	ESGARS ACRESPT LOTS 2-4 AND PT LOT 46 TWIN TRAILS AND PT SW 1/4 SEC-07-49- 31 DAF: BEG 754.57' E AND 45' S OF NW COR SW 1/4 TH S 1065' MOL TH W 140' MOL TH S 57' MOL TH E 146' MOL TH N 30' MOL TH E 139'; MOL TH NELY 45' MOL TH N 457' MOL TH E 390' MOL TH N 371' MOL TH NWLY 116' MOL TH N 194' MOL TH W 444' MOL TO POB
				ESGARS ACRESPT LOTS 2-4 AND PT LOT 46 TWIN TRAILS AND PT SW 1/4 SEC-07-49- 31 DAF: BEG 1198' MOL E AND 45' S OF NW COR SW 1/4 TH 82' MOL TH SELY 64' MOL TH S 127' MOL TH SELY ALG CURV LF 103' TH E 5' TH; SELY ALG CURV LF 60.49' TH S 25.19' TH E 19.9' TH S 20' THE E 20' TH SELY ALG CURV RI 74.67' TH S 544.26' TH W 331.02' TH S 53 DEG W 6091' TH W 144.68' TH N 457' MOL
2	16641 E 23RD ST S	25-430-02-49-01-3-00-000	T-L HUB LLC	TH E 390' MOL TH N 371' MOL TH; NWLY 116' MOL TH N 194' MOL TO POB SEC-07 TWP-49 RNG-31; PT SW 1/4 DAF: BEG 1428.93' E AND 45' S OF NW COR SW 1/4 TH S; 305.88' TH N 37 DEG W 12.56' ALG E ROW HUB DR TH NWLY 47.4'; ALG ROW CURV TO RI TH N 67 DEG E 5' TH NWLY 76.82' ALG
3	2301 S HUB DR	25-430-09-03-00-0-00-000	T-L HUB LLC	CURV; TO RI TH N 115.5' TH N 37 DEG E 78.02' TO POB

See full legal description of Redevelopment Area on following page.

HUB DRIVE REDEVELOPMENT AREA LEGAL DESCRIPTION

A tract of land being part of LOT 46, "TWIN TRAILS" and part of LOTS 2, 3 and 4, "ESGAR'S ACRES", both subdivisions in Independence, Jackson County, Missouri and part of the North 1/2 of the Southwest 1/4 of Section 7, Township 49 North, Range 31 West, more particularly described as follows:

Beginning at a point on the East line of LOT 5, of said "TWIN TRAILS", said point being on the South right-of-way line of 23rd Street; thence South 87 degrees 43 minutes 04 seconds East (deed North 89 degrees 59 minutes 38 seconds East), along said South right-of-way of 23rd Street, 45.00 feet from the centerline thereof, a distance of 674.36 feet to a point 93.00 feet East of the West line of the Northeast 1/4 of the Southwest 1/4 of said Section 7; thence South 02 degrees 07 minutes 36 seconds West, (deed South 0 degrees 07 minutes 12 seconds East), parallel with said West line, a distance of 397.99 feet (deed 398.95 feet); thence South 87 degrees 43 minutes 04 seconds East, (deed North 89 degrees 59 minutes 38 seconds East), a distance of 71.33 feet (deed 70.84 feet); thence South 02 degrees 07 minutes 36 seconds West (deed South 0 degrees 06 minutes 14 seconds East), a distance of 616.40 feet (deed 615.44 feet) to a point; thence North 88 degrees 14 minutes 06 seconds West, (deed South 89 degrees 24 minutes 54 seconds West, a distance of 380.82 feet (deed 381.02 feet); thence South 55 degrees 50 minutes 03 seconds West (deed South 53 degrees 29 minutes 03 seconds West), a distance of 60.91 feet; thence North 88 degrees 04 minutes 46 seconds West (deed South 89 degrees 34 minutes 14 seconds West), a distance of 144.65 feet (deed 144.68 feet); thence South 40 degrees 11 minutes 12 seconds West (deed South 37 degrees 50 minutes 12 seconds West), a distance of 46.73 feet; thence North 87 degrees 45 minutes 53 seconds West (deed South 89 degrees 53 minutes 07 seconds West), a distance of 135.20 feet (deed 135.22 feet) to a point on the East line of LOT 46 of above said "TWIN TRAILS"; thence South 01 degree 45 minutes 09 seconds West (deed South 0 degrees 27 minutes 09 seconds East) along said East line, a distance of 28.34 feet to the Southeast corner of above said LOT 46; thence North 87 degrees 58 minutes 02 seconds West (deed South 89 degrees 56 minutes 15 seconds West) along the South line of above said LOT 46, a distance of 142.77 feet to the Southwest corner of said LOT 46; thence North 01 degree 45 minutes 09 seconds East (deed North 0 degrees 27 minutes 09 seconds West) along the West line of LOT 46, a distance of 55.22 feet; thence South 87 degrees 58 minutes 02 seconds East (deed North 88 degrees 11 minutes 41 seconds East), a distance of 142.77 feet (deed 142.81 feet) to the East line of above said LOT 46; thence North 01 degree 45 minutes 09 seconds East (deed North 0 degrees 27 minutes 09 seconds West) along the East line of LOTS 5 through 13 and part of LOT 46 of above said "TWIN TRAILS", a distance of 1065.07 feet to the point of beginning.

TOGETHER WITH all of the public street known as Hub Drive east of and adjacent to the foregoing parcel.

Appendix B

Property Valuation & Taxes

Hub Drive Redevelopment Area Blight Study

Map							Та	ixes	
No.	Tax Parcel ID Number	2018	2019	2020	2021	2022	2022	Delinquent	NOTES
1	25-430-02-49-01-4-00-000	1,064,832	1,152,000	1,152,000	1,152,000	1,152,000	101,649.02	0.00	
2	25-430-02-49-01-3-00-000	675,957	777,350	777,350	768,000	768,000	67,766.02	0.00	
3	25-430-09-03-00-0-00-000	12,383	14,240	14,240	14,400	14,400	1,270.61	0.00	
Т	otal	1,753,172	1,943,590	1,943,590	1,934,400	1,934,400	170,685.65	0.00	
А	nnual Change %		10.86%	0.00%	-0.47%	0.00%			
C	Cumulative Change %		10.86%	10.86%	10.34%	10.34%			

Appendix C

Summary of Properties & Blighting Factors Present

<u>No.</u>	Parcel Address	Parcel APN (County)	Insanitary or unsafe conditions	Deterioration of site improvements	Endangerment of life or property by fire, other causes	TOTAL	Acreage	Predominance of Blighting Factors Present
1	16611 E 23RD ST S	25-430-02-49-01-4-00-000				2	9.14	
2	16641 E 23RD ST S	25-430-02-49-01-3-00-000	•	•		2	6.56	
3	2301 S HUB DR	25-430-09-03-00-0-00-000				0	0.22	
	TOTALS		2	2		4	15.92	2
			15.7 98.6%	15.7 98.6%	0.0 0.0%			15.7 98.6%

Appendix D

Certification / Assumptions & Limiting Conditions / Qualifications

Certification

I certify that, to the best of my knowledge and belief...

- 1. The statements of fact contained in this report are true and correct.
- 2. The reported analyses, opinions, and conclusions are limited only by the reported assumptions and limiting conditions, and are our personal, unbiased professional analyses, opinions, and conclusions.
- 3. We have no present or prospective interest in the property that is the subject of this report, and we have no personal interest with respect to the parties involved.
- 4. We have no bias with respect to the property that is the subject of this report or to the parties involved with this assignment.
- 5. Our compensation is not contingent on an action or event resulting from the analyses, opinions, or conclusions in, or the use of, this report.
- 6. Patrick Sterrett has made a personal inspection of the property that is the subject of this report February 13, 2023.
- 7. This study is not based on a requested result or a specific conclusion.
- 8. We have not relied on unsupported conclusions relating to characteristics such as race, color, religion, national origin, gender, marital status, familial status, age, receipt of public assistance income, handicap, or an unsupported conclusion that homogeneity of such characteristics is necessary to maximize value.

Drenet

Patrick Sterrett Sterrett Urban, LLC

Assumptions & Limiting Conditions

This Blight Study is subject to the following limiting conditions and assumptions:

- 1. The reported analyses, opinions, and conclusions are limited only by the reported assumptions and limiting conditions, and are Sterrett Urban's unbiased professional analyses, opinions, and conclusions.
- 2. Information provided and utilized by various secondary sources is assumed to be accurate. Sterrett Urban cannot guarantee information obtained from secondary sources.
- 3. The nature of real estate development is unpredictable and often tumultuous. In particular, the natural course of development is difficult to predict and forecast. Sterrett Urban deems our projections as reasonable considering the current and obtained information.
- 4. Sterrett Urban has considered and analyzed the existing conditions concerning the subject property within the redevelopment area. We have considered these existing conditions when forming our analysis and conclusions. However, it should be understood that conditions are subject to change without warning, and potential changes could substantially affect our recommendations.
- 5. Our analyses, opinions and conclusions were prepared in conformance with the Code of Professional Ethics and Standards of the American Institute of Certified Planners.



Principal

Urban Planning & Development Services

Sterrett Urban LLC is an urban planning and real estate development advisory firm which counsels an array of public and institutional clients, as well as private investors and developers, interested in bringing development projects and revitalization efforts to fruition. **Sterrett Urban LLC** has unmatched experience and expertise providing redevelopment, community planning, and economic development strategies and implementation services for a wide variety of product types and settings.

The firm, founded in 2006, is led by Patrick Sterrett, a certified urban planner who has more than twenty-five years of experience forging partnerships, managing complex real estate development projects, and creating vibrant, sustainable urban plans and designs. Current and recent work includes creating a development program and financing strategies for a \$20 million mixed-use project on Troost Avenue; developing a strategy to unwind the original financing framework Mr. Sterrett helped originate for the LAMP nonprofit campus that involves tax abatement, New Markets tax credits, and Historic Preservation tax credits; land use planner for the redevelopment of the three million square foot former Bannister Federal Complex; continued management of two community improvement districts originally formed by Mr. Sterrett for others; and the development of financing strategies for a \$20 million charter school in Kansas City, Missouri and a \$5.5 million social service center and health clinic in Kansas City, Kansas, both of which may include the use of tax credits and tax abatement.

Prior to forming **Sterrett Urban LLC** in 2006, Mr. Sterrett spent eleven years at the Economic Development Corporation of Kansas City, Missouri (EDC) and initiated and/or managed for the public sector some of the largest pioneering redevelopment projects in recent memory in Kansas City and in the country. During his tenure at the EDC, Mr. Sterrett provided staffing to each of the redevelopment agencies and also served as Executive Director of the Port Authority, where he managed land development, the negotiation of redevelopment agreements and creation of mixed–use development programs for the Kansas City Riverfront, former Richards–Gebaur Airport as an intermodal hub, a mixed–use village within the Columbus Park Neighborhood, and creation/implementation of a redevelopment strategy for the Crossroads Arts District.

Mr. Sterrett's work has been featured in local and national publications, and his work in the Crossroads Arts District and the Power & Light District in Kansas City has been recognized by the International Economic Development Council as exemplary of the most advanced redevelopment methods to revitalize distressed areas, including brownfields.

Mr. Sterrett earned a Bachelor Architecture and a Master of Urban Planning with a concentration in housing and community development from the University of Kansas.

Principal

STERRETTURBAN

Urban Planning & Development Services

Select Professional Experience

Sterrett Urban LLC

Owner/Principal

2006 - Current

<u>Redevelopment Planning/Building Condition Studies</u> Blight Study Independence Marketplace (TIF); WNQE Independence VI, LLC; Independence, MO

Blight Study 11828 NW Plaza Circle Community Improvement District; Yashoda Hotels, LLC; Kansas City, MO

Blight Study 7611 NW 97th Terrace Community Improvement District; BVM PLATT CITY, LLC; Kansas City, MO

*Blight Study Ten Main Urban Renewal Area (LCRA); LCRA of Kansas City, MO; Kansas City, MO

Blight Study Brookfield Building (Chapter 353); Brookfield Hotel Investment, LLC; Kansas City, MO

*Blight Study Kansas City Convention Center Headquarters Hotel (TIF); TIF Commission of Kansas City, MO; Kansas City, MO

*Blight Study Mt. Cleveland Urban Renewal Area (LCRA); LCRA of Kansas City, MO; Kansas City, MO

*Blight Study 63rd & Holmes Urban Renewal Area (LCRA); LCRA of Kansas City, MO; Kansas City, MO

Blight Study 23rd & Sterling Community Improvement District; McKeever Enterprises, Inc.; Independence, MO

General Development Plan and Qualifications Analysis (Blight) 17th & Madison (PIEA); PIEA of Kansas City, MO; Kansas City, MO

General Development Plan and Qualifications Analysis (Blight) 63rd Street Corridor (PIEA); PIEA of Kansas City, MO; Kansas City, MO



Principal

Urban Planning & Development Services

<u>REDEVELOPMENT PLANNING/BUILDING CONDITION STUDIES (CONTINUED)</u> General Development Plan and Qualifications Analysis (Blight) Green Village (PIEA); PIEA of Kansas City, MO; Kansas City, MO

Blight Study 32nd Street Place (TIF); Woodsonia Joplin, LLC; Joplin, MO

Blight Study 32nd Street Place Community Improvement District; Woodsonia Joplin, LLC; Joplin, MO

*Blight Study Linwood/Prospect (TIF); TIF Commission of Kansas City, MO; Kansas City, MO

*Blight Study Oak Park Urban Renewal Area (LCRA); LCRA of Kansas City, MO; Kansas City, MO

Blight Study 16 Main Street (Chapter 353); PC Homes, LLC; Parkville, MO

Blight Study NE 58th Street & N. Oak Trafficway (Chapter 353); North Eagle Properties, LLC; Gladstone, MO

Blight Study Twin Creeks Center Community Improvement District; White Goss, Attorneys at Law; Kansas City, MO

Blight Study 325 E. 31st Street Community Improvement District; Syndicate Property Holdings 1, LLC; Kansas City, MO

Blight Study 612 W. 47th Street Community Improvement District; JH Investors, LLC; Kansas City, MO

Blight Study 801 Westport Road Community Improvement District; GLI Hospitality & ADMJM WP1, LLC; Kansas City, MO

Development Plan & Blight Study 1411 Quebec (Chapter 353); MetroPark Warehouses, Inc.; North Kansas City, MO

Urban Renewal Plan & Blight Study 3200 Gillham Road Urban Renewal Area (LCRA); Exact Acme, LLC; Kansas City, MO



Principal

Urban Planning & Development Services

REDEVELOPMENT PLANNING/BUILDING CONDITION STUDIES (CONTINUED) *Blight Study 40 Highway & Noland Road (TIF); TIF Commission of Kansas City, MO; Kansas City, MO

Blight Study 89th & State Line Community Improvement District; State Line Corner, LLC; Kansas City, MO

Blight Study Boomtown Central (TIF); Denali Summit, LLC; Joplin, MO

Blight Study - Court Testimony Armour/Gillham Corridor (PIEA); PIEA of Kansas City, MO; Kansas City, MO

Economic Development Area Aviara (TIF); City of Liberty, MO; Liberty, MO

Blight Study 4080 W. State Highway 76 (TIF); Fee/Hedrick Family Entertainment; Branson, MO

Blight Study

Creekside (TIF & CID); Parkville Development 38, LLC, Parkville Development 140, LLC, Parkville Development 50, LLC, Parkville Development VV1, LLC; Parkville, MO

Blight Study Johnson Drive & Renner Road (TIF); Kingdom Real Estate, LLC & Paru, LLC; Shawnee, KS

Blight Study Merriam Corners (TIF); Merriam Corners, LLC et al.; Merriam, KS

Urban Renewal Plan & Blight Study Midtown Infill Multifamily Housing Urban Renewal Area (LCRA); FFV Development, LLC; Kansas City, MO

Blight Study

NW 112th Street & I-29 Community Improvement District; Bank of Weston & WB Seventeen, LLC; Kansas City, MO

Blight Study NW Prairie View Road & NW 72nd Street (TIF & CID); North K I-29 2004, LLC; Kansas City, MO

*Blight Study

3800 Block of Prospect Ave Urban Renewal Area (LCRA); LCRA of Kansas City, MO; Kansas City, MO



Principal

Urban Planning & Development Services

<u>REDEVELOPMENT PLANNING/BUILDING CONDITION STUDIES (CONTINUED)</u> Blight Study Riverside Red X Community Improvement District; Riverside Red X, Inc.; Riverside, MO

Conservation Area Study Stag's Spring (TIF); Stag's Spring, LLC; Shawnee, KS

Blight Study 8th & Grand Boulevard (TIF, CID, LCRA, PIEA, Ch. 353); New Generation Construction; Kansas City, MO

Blight Study Turner Vista (TIF); College Park Developers, LLC; Kansas City, KS

Blight Study Villa West (TIF); 29th Street Partners, LLC; Topeka, KS

Blight Study Vivion Point Community Improvement District; Lockard Kansas City Holdings, LLC; Kansas City, MO

Blight Study Ward Parkway Plaza Community Improvement District; Greensboro Property Company, LLC; Kansas City, MO

Blight Study Tiffany Landing Community Improvement District; Tiffany Landing, LLC; Kansas City, MO

General Development Plan and Qualifications Analysis (Undeveloped Industrial Area) Frontage at Executive Park (PIEA), PIEA of Kansas City, MO; Kansas City, MO

General Development Plan and Qualifications Analysis (Blight) 22nd/23rd Street Connector (PIEA); PIEA of Kansas City, MO; Kansas City, MO

General Development Plan and Qualifications Analysis (Blight) 2nd Amended Ellison/Knickerbocker (PIEA), PIEA of Kansas City, MO; Kansas City, MO

*Blight Study Second & Delaware Development Plan (Chapter 353); Chapter 353 Advisory Board of Kansas City, MO; Kansas City, MO

*Blight Study Commerce Tower Urban Renewal Area (LCRA); LCRA of Kansas City, MO; Kansas City, MO



Principal

Urban Planning & Development Services

REDEVELOPMENT PLANNING/BUILDING CONDITION STUDIES (CONTINUED) *Blight Study Key Coalition Neighborhood Urban Renewal Area (LCRA); LCRA of Kansas City, MO; Kansas City, MO

General Development Plan and Qualifications Analysis (Insanitary Area) Victory Court (PIEA); PIEA of Kansas City, MO; Kansas City, MO

General Development Plan and Qualifications Analysis (Blight) I-35 & W. 13th Street (PIEA); PIEA of Kansas City, MO; Kansas City, MO

General Development Plan and Qualifications Analysis (Blight) Troost Bannister (PIEA); PIEA of Kansas City, MO; Kansas City, MO

General Development Plan and Qualifications Analysis (Insanitary Area) Seven301 (PIEA); PIEA of Kansas City, MO; Kansas City, MO

General Development Plan and Qualifications Analysis (Blight) Oxford on the Blue (PIEA); PIEA of Kansas City, MO; Kansas City, MO

General Development Plan and Qualifications Analysis (Blight) 1st Amended Ellison/Knickerbocker (PIEA); PIEA of Kansas City, MO; Kansas City, MO

*Blight Study Bannister & I-435 (TIF); TIF Commission of Kansas City, MO; Kansas City, MO

General Development Plan and Qualifications Analysis (Blight) 1st Amended Armour/Gillham Corridor (PIEA); PIEA of Kansas City, MO; Kansas City, MO

Blight Study Addendum (Social Liabilities) Armour/Gillham Corridor (PIEA); PIEA of Kansas City, MO; Kansas City, MO

Blight Study Liberty Commons (TIF); City of Liberty, MO; Liberty, MO

Blight Study Hospital Hill III Urban Renewal Area (LCRA); LCRA of Kansas City, MO; Kansas City, MO

General Development Plan and Qualifications Analysis (Insanitary Area) Hawthorne Road (PIEA); PIEA of Kansas City, MO; Kansas City, MO



Principal

Urban Planning & Development Services

<u>REDEVELOPMENT PLANNING/BUILDING CONDITION STUDIES (CONTINUED)</u> General Development Plan Amended/Restated Folgers Coffee Company (PIEA); PIEA of Kansas City, MO; Kansas City, MO

Blight Study Inter-State Building Development Plan (Chapter 353); Abbot Properties; Kansas City, MO

General Development Plan & Blight Study 39th Terrace (PIEA), PIEA of Kansas City, MO; Kansas City, MO

Blight Study Truman-Hardesty (TIF); TIF Commission of Kansas City, MO; Kansas City, MO

Blight Study Oak Barry Community Improvement District; MD Management; Kansas City, MO

General Development Plan & Blight Study Metro North Mall (PIEA); PIEA of Kansas City, MO; Kansas City, MO

Blight Study Metro North Square Community Improvement District; MD Management; Kansas City, MO

General Development Plan & Blight Study 155th & Kensington (PIEA); PIEA of Kansas City, MO; Kansas City, MO

Blight Study Hospital Hill III Urban Renewal Area (LCRA); LCRA of Kansas City, MO; Kansas City, MO

Blight Study Update Columbus Park Urban Renewal Area (LCRA); LCRA of Kansas City, MO; Kansas City, MO

General Development Plan & Blight Study Troost-Rockhill (PIEA); PIEA of Kansas City, MO; Kansas City, MO

Blight Feasibility & Redevelopment Boundary Analysis Northwest Briarcliff Road Corridor, City of Kansas City, MO

General Development Plan & Blight Study Valentine-Broadway (PIEA); PIEA of Kansas City, MO; Kansas City, MO



Principal

Urban Planning & Development Services

<u>REDEVELOPMENT PLANNING/BUILDING CONDITION STUDIES (CONTINUED)</u> General Development Plan & Blight Study Westport-Main (PIEA); PIEA of Kansas City, MO; Kansas City, MO

Blight Study Indiana Corridor Urban Renewal Area (LCRA); LCRA of Kansas City, MO; Kansas City, MO

Blight Study Troost/Paseo Urban Renewal Area (LCRA); LCRA of Kansas City, MO; Kansas City, MO

General Development Plan & Blight Study Blue Valley (PIEA); PIEA of Kansas City, MO; Kansas City, MO

Blight Study Martin City Corridor Urban Renewal Area (LCRA); LCRA of Kansas City, MO; Kansas City, MO

Blight Study Longfellow-Dutch Hill Urban Renewal Area (LCRA); LCRA of Kansas City, MO; Kansas City, MO

General Development Plan & Blight Study Stuart Hall/HD Lee (PIEA); PIEA of Kansas City, MO; Kansas City, MO

Blight Study & Urban Renewal Plan Columbus Park Urban Renewal Area (LCRA); LCRA of Kansas City, MO; Kansas City, MO

*In conjunction with APD Urban Planning & Management, LLC

Economic Development Corporation of Kansas City, Missouri

1995 - 2006

Executive Director, Port Authority of Kansas City, Missouri Planner / Senior Planner

Author of the following plans and studies: Riverfront TIF Plan / Blight Study 74th & Wornall TIF Plan / Blight Study (plan not approved) 19th Terrace TIF Plan / Conservation Study 22nd & Main St. TIF Plan / Conservation Study 47th & Roanoke TIF Plan Prospect North TIF Plan Jazz District TIF Plan Pershing Road TIF Plan Eastwood Urban Renewal Plan / Blight Study South 31st Street Urban Renewal Plan / Blight Study Longfellow-Dutch Hill Urban Renewal Plan

EXHIBIT 7

EVIDENCE OF COMMITMENTS TO FINANCE

See Following Page

INLAND MORTGAGE CAPITAL, LLC 2901 Butterfield Road Oak Brook, IL 60523

February 16, 2023

T-L Hub, LLC c/o Tri-Land Developments, Inc. One East Oak Hill Drive #302 Westmont, IL 60559 Attn: Richard Dube

RE: Proposed Hub Shopping Center project at 16611-16703 E. 23rd Street in Independence, MO

Dear Rich:

This letter evidences Inland Mortgage Capital, LLC's continued interest in financing the Hub Shopping Center project at 16611-16703 E. 23rd Street in Independence, MO. Such preliminary commitment is contingent upon the availability of sufficient tax increment financing ("TIF"), TDD, and CID financing. Our interest remains subject to customary underwriting and due diligence as well as final credit approval from our committees. This letter should not be construed as a binding obligation and you should not rely on it as such.

We appreciate the opportunity to work with you on this transaction and look forward to additional discussions about the Project.

Sincere

President Inland Mortgage Capital, LLC

EXHIBIT 8

RELOCATION ASSISTANCE PLAN FOR BUSINESSES & RESIDENCES

See Following Page

RELOCATION ASSISTANCE PLAN FOR BUSINESSES & RESIDENCES

This Relocation Plan governs relocation assistance which shall be paid in conjunction with implementation of the TIF Plan as required by the Act. Under Missouri law, any municipality utilizing the redevelopment tools provided under Chapter 99, RSMo., for redevelopment activities which cause displacement must adopt by rule or ordinance a relocation policy which meets the requirements set forth in Section 523.200-215 RSMo., (the "Relocation Statute"). This Relocation Plan adopts the minimum statutory requirements of the Relocation Statute which is incorporated herein.

<u>EXHIBIT 9</u>

AFFIDAVIT

See Following Pages

AFFIDAVIT

STATE OF <u>Illing</u> COUNTY OF <u>Do Page</u>)) S.S.

Pursuant to Subsection 99.820.1(1), R.S.Mo., as amended, **T-L HUB LLC** has expressed an interest in the redevelopment of the HUB Drive Tax Increment Financing Redevelopment Plan (the "Plan") in Independence, Missouri ("City") and submitted a tax increment finance cost benefit analysis (the "Cost Benefit Analysis") along with the Plan. The Plan is to be submitted for consideration and approval by The Tax Increment Financing Commission of the City ("Commission"), to which this Affidavit is attached or with which this Affidavit is submitted, states and deposes upon oath as follows:

1. The Redevelopment Area consists of approximately 16 +/- acres plus adjacent street right of way located in the City and as legally described in the Plan.

2. Based upon the Blight Study, the Redevelopment Area, on the whole, is a blighted area (as defined in The Real Property Tax Increment Allocation Redevelopment Act, Sections 99.800, *et seq.*, R.S.Mo., as amended) because within the Redevelopment Area there exists, among other factors, a predominance of insanitary or unsafe conditions and deterioration of site improvements that constitute an economic or social liability and a menace to public health, safety, or welfare, all as shown in the blight study included as part of the proposed Plan. The Redevelopment Area has not recently been subject to growth and development through investment by private enterprise and would not reasonably be anticipated to be developed without the adoption of tax increment financing. In addition, the cost of curing the existing conditions and construction of improvements pursuant to the Plan are not economically viable if fully borne by the Redeveloper.

3. The Cost Benefit Analysis shows the economic impact of the Plan on each taxing district.

4. As demonstrated in the calculations of return on investment contained in the Cost Benefit Analysis, the Plan projects are not economically viable to the Redeveloper without such assistance.

5. As demonstrated in the calculations of return on investment contained in the Cost Benefit Analysis, the Plan projects are financially feasible with the assistance described.


5. The information submitted to the Commission, and the statements and averments in this Affidavit are, to the best of its knowledge and belief, true, accurate and complete in all material respects.

FURTHER, AFFIANT SAITH NAUGHT.

T-L HUB LLC By Richard F. Dube, President

Subscribed and sworn to before me, the undersigned Notary Public in and for said County and State, this $\underline{\$}^{4/2}$ day of March, 2023.

{Notarial Seal/Stamp}



Sinda A. O'Seary Signature of Notary Linda A. O'Leary Typed/Printed Name of Notary Public

My Commission expires:

april 12,2025

EXHIBIT 10

ESTIMATED REDEVELOPMENT SCHEDULE

	Estimated Commencement	Estimated Completion
Redevelopment	2023 - 2024	2025 - 2026

City of Independence, Missouri (HUB Drive)

TAX INCREMENT FINANCE COST-BENEFIT ANALYSIS

FOR THE

HUB DRIVE TAX INCREMENT FINANCING REDEVELOPMENT PLAN

MARCH 8, 2023

PREPARED BY: IRR CORPORATE & PUBLIC FINANCE

Table of Contents

Cover Page	1
Table of Contents	2
Purpose and Descriptions	3
Initial Equalized Assessed Valuations	4
Projections and Key Assumptions	5
Projections by Taxing District	6
But-For Analysis	7
Summary of Benefits to Taxing Districts	8
City of Independence	9
Jackson County	10
State of Missouri	11
Mid-Continent Library	12
Jackson County Mental Health	13
Jackson County Board of Disabled Services	14
Metropolitan Junior College	15
School - Independence School #30	16
Kansas City Zoological District	17

Disclaimers:

(1) Any projections contained herein are preliminary. These indications are provided solely for your information and consideration, are subject to change at any time without notice. The information contained in this presentation includes results of analyses from a quantitative model which represents potential future events that may or may not be realized, and is not a complete analysis of every material fact. Any estimates included herein constitute our judgment as of the date hereof and are subject to change without any notice.

(2) IRR C&P is not acting as an advisor to a municipal entity or obligated person and does not owe a fiduciary duty pursuant to Section 15B of the Exchange Act to any municipal entity or obligated person with respect to the information and material contained in this communication.

(3) IRR C&P is acting for its own interests or the interests of a client which is not a municipal entity or obligated person. A municipal entity or obligated person should discuss any information and material contained in this communication with any and all internal or external advisors and experts that the municipal entity or obligated person deems appropriate before acting on this information or material.

(4) The attached analysis, prepared by IRR Corporate and Public Finance, LLC ("IRR C&P"), contains factual and general information and is not recommending an action to a municipal entity or obligated person with respect to the structure, timing, or terms of any municipal financial products. Any examples, analyses, scenarios, or options contained in this communication are not a recommendation or advice to any municipal entity or obligated person.

(5) Prior to any Transaction, you should determine, without reliance upon us or our affiliates, the economic risks and merits (and independently determine that you are able to assume these risks) as well as the legal, tax and accounting characterizations and consequences of any such Transaction. In this regard, by accepting this presentation, you acknowledge that (a) we are not in the business of providing (and you are not relying on us for) legal, tax or accounting advice, (b) there may be legal, tax or accounting risks associated with any Transaction, (c) you should receive (and rely on) separate and qualified legal, tax and accounting advice and (d) you should apprise senior management in your organization as to such legal, tax and accounting advice (and any risks associated with any Transaction) and our disclaimer as to these matters.

(6) IRS Circular 230 Disclosure: IRR Corporate & Public Finance, LLC and its affiliates do not provide tax or legal advice. Any discussion of tax matters in these materials is not intended or written to be used, and cannot be used or relied upon, by you for the purpose of avoiding any tax penalties. Accordingly, you should seek advice based on your particular circumstances from an independent tax advisor.

HUB DRIVE TAX INCREMENT FINANCING REDEVELOPMENT PLAN COST-BENEFIT ANALYSIS

Purpose of Cost-Benefit Analysis

The Real Property Tax Increment Allocation Redevelopment Act, Sections 99.800 to 99.865 of the Revised Statutes of Missouri, as amended (the "TIF Act"), requires that, in connection with the approval of a redevelopment plan, the governing body of a municipality make the finding that:

A cost-benefit analysis showing the economic impact of the plan on each taxing district which is at least partially within the boundaries of the redevelopment area [has been prepared]. The analysis shall show the impact on the economy if the project is not built, and is built pursuant to the redevelopment plan under consideration. The cost benefit analysis shall include a fiscal impact study on every affected political subdivision, and sufficient information from the developer for the commission established in section 99.820 to evaluate whether the project as proposed is financially feasible (Section 99.810.1(5) of the TIF Act).

The purpose of this Cost-Benefit Analysis is to satisfy the requirement in the TIF Act that a cost-benefit analysis be prepared in connection with the proposed HUB Drive Tax Increment Financing Redevelopment Plan (the "Redevelopment Plan").

Description of Project

This Cost-Benefit Analysis and the Redevelopment Plan pertains to approximately 16 acres of property within the City of Independence, in Jackson County, Missouri (the "Redevelopment Area"), as further described in the Redevelopment Plan. All undefined capitalized terms used herein shall have the meaning described in the Redevelopment Plan.

Description of Analysis

This Cost-Benefit Analysis evaluates the economic impact on the economy and on the applicable taxing districts if the Redevelopment Project is built and is not built pursuant to the Redevelopment Plan. For each applicable taxing jurisdiction, the following tables contained in this analysis show the projected real property tax and sales tax revenues if the Redevelopment Project is built (the "With Redevelopment") columns and also show the projected real property and sales tax revenues if the Redevelopment Project is not built (the "Without Redevelopment") columns over the 23-year term of tax increment financing.

Key Assumptions

Key assumptions utilized in preparation of the cost-benefit analysis including property tax rates, sales tax rates, base assessed value, projected assessed values, and projected taxable sales can be found on the following pages. Information used to create the financial projections contained in this Cost-Benefit Analysis was obtained from the Redeveloper, the County and other related sources. The financial projections are subject to numerous variables and assumptions, and no guarantee can be made regarding the accuracy of the projections. Actual performance of the Redevelopment Project over the time period examined in this Cost-Benefit Analysis may be materially different than the financial projections contained herein.

Initial Equalized Assessed Valuations

Parcel Number	Owner	2022 Assessed Value
25-430-02-49-01-4-00-000	T-L HUB LLC	\$ 1,152,000
25-430-02-49-01-3-00-000	T-L HUB LLC	\$ 768,000
25-430-09-03-00-0-00-000	T-L HUB LLC	\$ 14,400
TOTAL		\$ 1,934,400

Source: Jackson County

			The HUB Public Finance Revenues															
			TIF Ad Valorem						TIF Sales Tax EATS, TDD S	ales Tax, CID Sales Tax	, CID SA							
CID / TDD Year	TIF Year	Year	Total Appraised Value	Total Assessed Value	Base Assessed Value	Incremental Assessed Value	e	Total Ad Valorem	Total TIF Taxable Sales	Base Taxable Sales	Incrementa Taxable Sale		TIF Sales Tax (EATS)	Shopping Center Taxable Sales	CID Sales Tax (EATS & Non-EATS)	TDD Sales Tax (EATs & Non-EATs)	CID Special Assessment	GRAND TOTAL
				\$ -	\$ 1,934,400			3.6436		\$ 31,787,596			1.7500%		1.00%	1.00%	\$0.50	
1		2023	\$ 6,105,450	\$ 1,953,744	\$ 1,934,400	\$ 19,34	44 \$	-	\$ 31,787,596	\$ 31,787,596	\$ -	. ;	\$-	\$ 31,787,596	\$ 77,880	\$ 77,880	\$ 70,006	\$ 225,765
2	1	2024	\$ 6,105,450		\$ 1,934,400			686	\$ 29,743,746				~	\$ 29,743,746				\$ 655,061
3	2	2025	\$ 10,429,110		\$ 1,934,400			686	\$ 39,813,563		\$ 8,025,9			\$ 39,813,563	\$ 390,173			\$ 995,582
4	3	2026	\$ 12,026,610		\$ 1,934,400				\$ 44,889,967		\$ 13,102,3			\$ 44,889,967	\$ 439,922			
5	4	2027	\$ 12,268,345								\$ 13,551,2			\$ 45,338,867	\$ 444,321			
6	5	2028	\$ 12,268,345		\$ 1,934,400			70,674			\$ 14,004,6			\$ 45,792,255				
7	6	2029	\$ 12,514,939	, ,,,,,,,,,,,,,,,,,,,,,,,,,,,,,,,,,,,,,	\$ 1,934,400			70,674	\$ 46,250,178		\$ 14,462,5			\$ 46,250,178				
8	7	2030	\$ 12,514,939		\$ 1,934,400			73,474	\$ 46,712,680		\$ 14,925,0			\$ 46,712,680	\$ 457,784			
9	8	2031	\$ 12,766,489					,	\$ 47,179,807		\$ 15,392,2			\$ 47,179,807	\$ 462,362			
10	9	2032	\$ 12,766,489	\$ 4,085,276	\$ 1,934,400				\$ 47,651,605		\$ 15,864,0			\$ 47,651,605				
11 12	10 11	2033 2034	\$ 13,023,095	\$ 4,167,390	\$ 1,934,400			76,331 79,245	\$ 48,128,121		\$ 16,340,5			\$ 48,128,121 \$ 48,609,402	\$ 471,656			\$ 1,373,876 \$ 1,394,309
12	11	2034	\$ 13,023,095 \$ 13,284,859		\$ 1,934,400 \$ 1,934,400				\$ 48,609,402 \$ 49,095,496		\$ 16,821,8 \$ 17,307,9			\$ 48,609,402 \$ 49,095,496	\$ 476,372 \$ 481,136			
13	12	2035	\$ 13,284,859 \$ 13,284,859		\$ 1,934,400 \$ 1,934,400			82,217	\$ 49,095,496 \$ 49,586,451		\$ 17,307,9			\$ 49,095,496 \$ 49,586,451	\$ 481,136 \$ 485,947			
14	13	2030	\$ 13,551,885		\$ 1,934,400			82,217	\$ 50,082,315		\$ 18,294,7			\$ 50,082,315	\$ 490,807		\$ 79,713	\$ 1,450,895
16	14	2037	\$ 13,551,885		\$ 1,934,400			85,250	\$ 50,583,139		\$ 18,795,5			\$ 50,583,139	\$ 495,715			
10	16	2038	\$ 13,824,278		\$ 1,934,400			85,250	\$ 51,088,970		\$ 19,301,3			\$ 51,088,970				
18	17	2035	\$ 13,824,278	1	\$ 1,934,400			88,343	\$ 51,599,860		\$ 19,812,2			\$ 51,599,860	\$ 505,679			
19	18	2040	\$ 14,102,146		\$ 1,934,400			88,343	\$ 52,115,858		\$ 20,328,2			\$ 52,115,858	\$ 510,735			\$ 1,531,042
20	19	2042	\$ 14,102,146		\$ 1,934,400			91,499	\$ 52,637,017		\$ 20,849,4			\$ 52,637,017	\$ 515,843			
21	20	2043	\$ 14,385,599		\$ 1,934,400				\$ 53,163,387		\$ 21,375,7			\$ 53,163,387	\$ 521,001			
22	21	2044	\$ 14,385,599		\$ 1,934,400				\$ 53,695,021		\$ 21,907,4			\$ 53,695,021	\$ 526,211		\$ 79,713	
23	22	2045	\$ 14.674.750		\$ 1,934,400			94,718	\$ 54,231,971		\$ 22,444,3			\$ 54,231,971	\$ 531,473			
24	23	2046					\$	98,001	\$ 54,774,291	\$ 31,787,596	\$ 22,986,6	95	\$ 386,176	\$ 54,774,291	\$ 536,788	\$ 536,788	\$ 79,713	\$ 1,637,467
25		2047												\$ 55,322,034	\$ 542,156	\$ 542,156	\$ 79,713	\$ 1,164,025
26		2048												\$ 55,875,254	\$ 547,577	\$ 547,577	\$ 79,713	\$ 1,174,868
27		2049												\$ 56,434,007	\$ 553,053	\$ 553,053	\$ 79,713	\$ 1,185,820
28		2050												\$ 56,998,347	\$ 418,938	\$ 558,584		\$ 977,522
29		2051												\$ 57,568,330		\$ 564,170		\$ 564,170
30		2052												\$ 58,144,013		\$ 569,811		\$ 569,811
31		2053												\$ 58,725,454		\$ 575,509		\$ 575,509
TOT							\$	1,700,589					÷ :,::;;:::		\$ 13,044,691	\$ 14,893,827		
	@ 5.00%						\$	863,018				Ş			\$ 6,542,603	1	,,.	\$ 18,813,996
Estin	nated Net	t Proceeds	of Financing				\$	550,453				4,	\$ 2,094,591		\$ 4,173,023	\$ 4,448,145	\$ 733,788	\$ 12,000,000

Notes:		Sales Tax Rates			
1. Property Value Growth (annual)	1.00%		Total	Captured	Captured
2. Retail Sales Growth (annual):	1.00%	Independence, Missouri	Rate	% of Rate	Rate
3. Net Present Value:	5.00%	State of MO	4.225%	0%	0.000%
4. Retailer Holdback	2.00%	County - General	0.500%	50%	0.250%
5. City TIF Admin Fee	1.00%	County - Sports Complex	0.375%	0%	0.000%
6. State Collection Fee	1.00%	County - Anti-Drug	0.250%	50%	0.125%
7. County Collection Fee (PILOTS)	1.60%	County - Community Children Services	0.125%	0%	0.000%
8. County Collection Fee (CID SA)	1.00%	City - General	1.000%	50%	0.500%
9. CID Sales Tax	1.00%	City - Capital Improvements (Police)	0.125%	50%	0.063%
10. TDD Sales Tax	1.00%	City - Fire Protection	0.500%	50%	0.250%
11. TIF Project Area Activation Date	Late 2023	City - Streets	0.500%	50%	0.250%
12. CID/TDD Sales Tax Collection Start	Mid 2023	City - Parks	0.250%	50%	0.125%
13. Commercial Assessment Ratio	32.00%	City - Stormwater	0.250%	50%	0.125%
14. Assumes 3 month sales tax collection lag		Kansas City Zoological District	0.125%	50%	0.063%
		Subtotal	8.225%	21%	1.7500%
		CID Sales Tax	1.000%	100%	1.000%
		TDD Sales Tax	1.000%	100%	1.000%

Total

Independence, Missouri	Tax Levy Rate	% of Levy	Levy Captured
State	0.0300	0%	0.0000
Jackson County	0.5824	50%	0.2912
Replacement Tax	1.4370	0%	0.0000
City of Independence	0.6103	50%	0.3052
Independence School #30	5.4371	50%	2.7186
Mid-Continent Library	0.3468	50%	0.1734
Jackson County Mental Health	0.1077	50%	0.0539
Jackson County Board of Disabled Services	0.0663	0%	0.0000
Metropolitan Junior College	0.2028	50%	0.1014
Total	8.8204	41%	3.6436

Additional Notes:

10.225% (1) Any projections contained herein are preliminary. These indications are provided solely for your information and consideration, are subject to change at any time without notice. The information contained in this presentation may include results of analyses from a quantitative model which represent potential future events that may or may not be realized, and is not a complete analysis of every material fact. Any estimates included herein constitute our judgment as of the date hereof and are subject to change without any notice.

3.7500%

37%

(2) IRR C&P is not acting as an advisor to a municipal entity or obligated person and does not owe a fiduciary duty pursuant to Section 15B of the Exchange Act to any municipal entity or obligated person with respect to the information and material contained in this communication.

(3) IRR C&P is acting for its own interests or the interests of a client which is not a municipal entity or obligated person. A municipal entity or obligated person should discuss any information and material contained in this communication with any and all internal or external advisors and experts that the municipal entity or obligated person deems appropriate before acting on this information or material.

(4) The attached analysis, prepared by IRR Corporate and Public Finance, LLC ("IRR C&P"), contains factual and general information and is not recommending an action to a municipal entity or obligated person with respect to the structure, timing, or terms of any municipal financial products. Any examples, analyses, scenarios, or options contained in this communication are not a recommendation or advice to any municipal entity or obligated person.

(5) Prior to any Transaction, you should determine, without reliance upon us or our affiliates, the economic risks and merits (and independently determine that you are able to assume these risks) as well as the legal, tax and accounting characterizations and consequences of any such Transaction. In this regard, by accepting this presentation, you acknowledge that (a) we are not in the business of providing (and you are not relying on us for) legal, tax or accounting advice, (b) there may be legal, tax or accounting risks associated with any Transaction, (c) you should receive (and rely on) separate and qualified legal, tax and accounting advice and (d) you should apprise senior management in your organization as to such legal, tax and accounting advice (and any risks associated with any Transaction) and our disclaimer as to these matters.

(6) IRS Circular 230 Disclosure: IRR Corporate & Public Finance, LLC and its affiliates do not provide tax or legal advice. Any discussion of tax matters in these materials is not intended or written to be used, and cannot be used or relied upon, by you for the purpose of avoiding any tax penalties. Accordingly, you should seek advice based on your particular circumstances from an independent tax advisor.

		The HUB Public Finance	Revenues									
		TIF Ad Valorem							TIF Sales Tax EATS			
			City of		Mid-Continent	Jackson County Mental	Metropolitan Junior	Independence School		City of		Kansas City
	Year	Total Ad Valorem	Independence	Jackson County	Library	Health	College	#30	TIF Sales Tax (EATS)	Independence	Jackson County	Zoological District
		3.6436	0.3052	0.2912	0.1734	0.0539	0.1014	2.7186	1.7500%	1.3125%	0.3750%	0.0625%
1	2024	\$ 686	\$ 57	\$ 55	\$ 33	\$ 10	\$ 19	\$ 512	\$-	\$-	\$-	\$-
2	2025	\$ 686	\$ 57	\$ 55	\$ 33	\$ 10	\$ 19	\$ 512	\$ 134,836	\$ 101,127	\$ 28,893	\$ 4,816
3	2026	\$ 49,787	\$ 4,170	\$ 3,979	\$ 2,369	\$ 736	\$ 1,386	\$ 37,147	\$ 220,120	\$ 165,090	\$ 47,169	\$ 7,861
4	2027	\$ 67,928	\$ 5,689	\$ 5,429	\$ 3,233	\$ 1,004	\$ 1,890	\$ 50,683	\$ 227,661	\$ 170,746	\$ 48,785	\$ 8,131
5	2028	\$ 70,674			\$ 3,363	\$ 1,045	\$ 1,967					
6	2029	\$ 70,674		\$ 5,648	\$ 3,363					\$ 182,229		
7	2030	\$ 73,474			\$ 3,497	\$ 1,086				\$ 188,056		
8	2031	\$ 73,474			\$ 3,497	\$ 1,086						
9	2032	\$ 76,331			\$ 3,633	\$ 1,128	\$ 2,124			· · · ·		
10	2033	\$ 76,331			\$ 3,633					· · · ·		
11	2034	\$ 79,245			\$ 3,771	• • •	\$ 2,205			\$ 211,955		
12	2035	\$ 79,245			\$ 3,771							
13	2036	\$ 82,217			\$ 3,913					\$ 224,266		
14	2037	\$ 82,217			\$ 3,913					\$ 230,513		
15	2038	\$ 85,250			\$ 4,057	\$ 1,260						
16	2039	\$ 85,250			\$ 4,057	\$ 1,260						
17	2040	\$ 88,343			\$ 4,204	\$ 1,306				· · · ·		
18	2041	\$ 88,343			\$ 4,204	\$ 1,306				· · · ·		
19	2042	\$ 91,499			\$ 4,355							
20	2043	\$ 91,499								· · · · ·		
21	2044	\$ 94,718	,		\$ 4,508					· · · ·		
22 23	2045	\$ 94,718			\$ 4,508 \$ 4,664	\$ 1,400 \$ 1,448						
-	2046	\$ 98,001			· · · · · · · · · · · · · · · · · · ·							
T	OTAL	\$ 1,700,589	\$ 142,426	\$ 135,915	\$ 80,933	\$ 25,134	\$ 47,327	\$ 1,268,855	\$ 6,446,044	\$ 4,834,533	\$ 1,381,295	\$ 230,216

Notes:	
1. Property Value Growth (annual)	1.00%
2. Retail Sales Growth (annual):	1.00%
3. Net Present Value:	5.00%
4. Retailer Holdback	2.00%
5. City TIF Admin Fee	1.00%
6. State Collection Fee	1.00%
7. County Collection Fee (PILOTS)	1.60%
8. County Collection Fee (CID SA)	1.00%
9. CID Sales Tax	1.00%
10. TDD Sales Tax	1.00%
11. TIF Project Area Activation Date	Late 2023
12. CID/TDD Sales Tax Collection Start	Mid 2023
13. Commercial Assessment Ratio	32.00%
14. Assumes 3 month sales tax collection lag	

	Total	Captured	Captured
Independence, Missouri	Rate	% of Rate	Rate
State of MO	4.225%	0%	0.000%
County - General	0.500%	50%	0.250%
County - Sports Complex	0.375%	0%	0.000%
County - Anti-Drug	0.250%	50%	0.125%
County - Community Children Services	0.125%	0%	0.000%
City - General	1.000%	50%	0.500%
City - Capital Improvements (Police)	0.125%	50%	0.063%
City - Fire Protection	0.500%	50%	0.250%
City - Streets	0.500%	50%	0.250%
City - Parks	0.250%	50%	0.125%
City - Stormwater	0.250%	50%	0.125%
Kansas City Zoological District	0.125%	50%	0.063%
Subtotal	8.225%	21%	1.7500%
CID Sales Tax	1.000%	100%	1.000%
TDD Sales Tax	1.000%	100%	1.000%
Total	10.225%	37%	3.7500%

Property Tax Rates			
Independence, Missouri	Tax Levy Rate	% of Levy	Levy Captured
State	0.0300	0%	0.0000
Jackson County	0.5824	50%	0.2912
Replacement Tax	1.4370	0%	0.0000
City of Independence	0.6103	50%	0.3052
Independence School #30	5.4371	50%	2.7186
Mid-Continent Library	0.3468	50%	0.1734
Jackson County Mental Health	0.1077	50%	0.0539
Jackson County Board of Disabled Services	0.0663	0%	0.0000
Metropolitan Junior College	0.2028	50%	0.1014
Total	8.8204	41%	3.6436

Evidence of "But For" - Economic Feasibility Analysis

The calculated internal rates of return with and without the subsidy request, based on the project costs and operating revenues of the proposed project are shown in the table below. The internal rate of return with no economic development incentives is 0.53%. The rate of return without incentives does not result in a project that is financially feasible. The internal rate of return with economic development incentives is 10.20%. The rate of return with economic development incentives results in a market rate of return sufficient to warrant investment for the nature and level of risk associated with the Redevelopment Project.

BUDGET SUMMARY			STA	BILIZED OPERATING P	ROFORMA							
Acquisition Cost Building Construction Tenant Improvements & FFE Site Construction Professional Services (Eng/Arch/Legal/Consult/Other) Commissions & Marketing Financing & Carrying Costs Contingency TOTAL DEVELOPMENT COSTS Less: Costs By Others Less: Cay Fee Waivers Less: Sales Tax Exemptions TOTAL DEVELOPRE COSTS 23rd Street Corridor Project GRAND TOTAL COSTS		\$ 11,300,000 \$ 5,242,843 \$ 11,603,480 \$ 2,782,192 \$ 2,000,058 \$ 650,000 \$ 675,000 \$ 10,298,318 \$ 35,938,360 \$ 10,298,318 \$ 50,000 \$ 807,223 \$ 24,782,820 \$ 1,000,000 \$ 25,782,820	Effe Ope Tota	ss Revenue Potential Net Rent tective Gross Revenue erating Expenses Management Miscellaneous Expenses Admin Fee al Operating Expenses Operating Income	2	\$ \$ \$ \$ \$ \$ \$ \$ \$ \$ \$ \$ \$ \$ \$ \$ \$ \$ \$	1,931,083 1,931,083 77,243 53,529 54,916 370,732 4,404 560,824 1,370,260					
CASHFLOW		Year O	Year 1	Year 2	Year 3	Year 4	Year 5	Year 6	Year 7	Year 8	Year 9	Year 10
CASHFLOW Net Operating Income (NOI)	5%	\$ 789,140 \$	1,279,585 \$	1,370,260 \$	1,370,260 \$	1,370,260 \$	1,370,260 \$	1,438,773 \$	1,438,773 \$	1,438,773 \$	1,438,773 \$	1,438,773
SOURCES / USES Uses Total Development Costs 23rd Street Corridor Project Releasing Costs Total Uses	10%	\$ 24,782,820 \$ \$ 1,000,000 \$ - \$ \$ 25,782,820 \$	- \$ - \$ - \$	- \$ - \$ - \$	- \$ - \$ - \$	- \$ - \$ - \$	- \$ - \$ - \$	- \$ - \$ - \$	- \$ - \$ - \$	- \$ - \$ - \$	- \$ - \$ - \$	- 2,478,282 2,478,282
Sources Public Finance Proceeds to Developer Public Finance Proceeds to 23rd Street Corridor Project Pad Sale Proceeds Private Capital Total Sources		\$ 11,000,000 \$ \$ 1,000,000 \$ - \$ \$ 13,782,820 \$ \$ 25,782,820 \$	- \$ - \$ - \$ - \$	- \$ - \$ - \$	- \$ - \$ - \$ - \$	- \$ - \$ - \$ - \$	- \$ - \$ - \$ - \$	- \$ - \$ - \$ - \$	- \$ - \$ - \$ - \$	- \$ - \$ - \$ - \$	- \$ - \$ - \$ - \$	- 2,478,282 2,478,282
<u>REVERSION</u> Net Reversion Proceeds (x% Net Cap Rate) Sales Costs	9.50% 4.00%										\$ \$	15,144,974 (605,799)
UNLEVERAGED CASH FLOW ANALYSIS (i.e. Before Debt) Cash Flows with No Economic Development Incentives Internal Rate of Return (IRR)		Year 0 \$ (24,993,680) \$ 0.53%	Year 1 1,279,585 \$	Year 2 1,370,260 \$	Year 3 1,370,260 \$	Year 4 1,370,260 \$	Year 5 1,370,260 \$	Year 6 1,438,773 \$	Year 7 1,438,773 \$	Year 8 1,438,773 \$	Year 9 1,438,773 \$	Year 10 13,499,666
Cash Flows with Economic Development Incentives Internal Rate of Return (IRR)		\$ (12,993,680) \$ 10.20%	1,279,585 \$	1,370,260 \$	1,370,260 \$	1,370,260 \$	1,370,260 \$	1,438,773 \$	1,438,773 \$	1,438,773 \$	1,438,773 \$	13,499,666

HUB DRIVE TAX INCREMENT FINANCING COST-BENEFIT ANALYSIS

Summary of Cost-Benefit Analysis

The cost-benefit analysis shows that, over a twenty-three (23) year period the Taxing Districts, which levy taxes within the Redevelopment Area will enjoy an increase in tax revenues of approximately \$26.6 million resulting from increases to real property values and sales tax revenues. These additional tax revenues will allow these districts to provide additional services and better serve their constituents. Conservative estimates of the benefit to the Taxing Districts are as follows:

Taxing District	Benefit with Redevelopment	Benefit without Redevelopment	Net Benefit of Project
City	\$ 24,591,839	\$ 19,463,291	\$ 5,128,549
County	13,008,644	9,465,109	\$ 3,543,535
State	47,046,987	30,905,344	\$ 16,141,643
Mid-Continent Library	268,798	169,417	\$ 99,380
Jackson County Mental Health	82,215	52,006	\$ 30,209
Jackson County Board of Disabled Services	78,295	37,695	\$ 40,600
Metropolitan Junior College	185,281	112,597	\$ 72,684
School District – Independence School #30	3,756,162	2,435,595	\$ 1,320,567
Kansas City Zoological District	1,151,147	913,893	\$ 237,253
All Taxing Districts			\$ 26,614,420

			With Rede	velopment			Wit	hout Redevelopmen	t		
				M&M						M&M	
	Year	Sales Tax	Ad Valorem Taxes	Replacement Tax ⁽⁴⁾	Total Benefit	Sales Tax	1	Ad Valorem Taxes	Re	placement Tax ⁽⁴⁾	Total Benefit
1	2024	\$ 780,773	\$ 11,865	\$-	\$ 792,638	\$ 834,424	\$	11,806	\$	-	\$ 846,230
2	2025	\$ 939,765	\$ 11,865	\$-	\$ 951,630	\$ 834,424	\$	11,806	\$	-	\$ 846,230
3	2026	\$ 1,006,393	\$ 16,087	\$-	\$ 1,022,480	\$ 834,424	\$	11,806	\$	-	\$ 846,230
4	2027	\$ 1,012,285	\$ 17,647	\$-	\$ 1,029,931	\$ 834,424	\$	11,806	\$	-	\$ 846,230
5	2028	\$ 1,018,236	\$ 17,883	\$-	\$ 1,036,118	\$ 834,424	\$	11,806	\$	-	\$ 846,230
6	2029	\$ 1,024,246	\$ 17,883	\$-	\$ 1,042,128	\$ 834,424	\$	11,806	\$	-	\$ 846,230
7	2030	\$ 1,030,316	\$ 18,123	\$-	\$ 1,048,440	\$ 834,424	\$	11,806	\$	-	\$ 846,230
8	2031	\$ 1,036,447	\$ 18,123	\$-	\$ 1,054,571	\$ 834,424	\$	11,806	\$	-	\$ 846,230
9	2032	\$ 1,042,640	\$ 18,369	\$-	\$ 1,061,009	\$ 834,424	\$	11,806	\$	-	\$ 846,230
10	2033	\$ 1,048,894	\$ 18,369	\$-	\$ 1,067,263	\$ 834,424	\$	11,806	\$	-	\$ 846,230
11	2034	\$ 1,055,211	\$ 18,620	\$-	\$ 1,073,830	\$ 834,424	\$	11,806	\$	-	\$ 846,230
12	2035	\$ 1,061,591		\$-	\$ 1,080,210	\$ 834,424	\$	11,806	\$	-	\$ 846,230
13	2036	\$ 1,068,034	\$ 18,875	\$-	\$ 1,086,910	\$ 834,424	\$	11,806	\$	-	\$ 846,230
14	2037	\$ 1,074,543	\$ 18,875	\$-	\$ 1,093,418	\$ 834,424	\$	11,806	\$	-	\$ 846,230
15	2038	\$ 1,081,116	\$ 19,136	\$-	\$ 1,100,252	\$ 834,424	\$	11,806	\$	-	\$ 846,230
16	2039	\$ 1,087,755	\$ 19,136	\$-	\$ 1,106,891	\$ 834,424	\$	11,806	\$	-	\$ 846,230
17	2040	\$ 1,094,460	\$ 19,402	\$-	\$ 1,113,862	\$ 834,424	\$	11,806	\$	-	\$ 846,230
18	2041	\$ 1,101,233	\$ 19,402	\$-	\$ 1,120,635	\$ 834,424	\$	11,806	\$	-	\$ 846,230
19	2042	\$ 1,108,073	\$ 19,673	\$-	\$ 1,127,746	\$ 834,424	\$	11,806	\$	-	\$ 846,230
20	2043	\$ 1,114,982	\$ 19,673	\$-	\$ 1,134,655	\$ 834,424	\$	11,806	\$	-	\$ 846,230
21	2044	\$ 1,121,959	\$ 19,950	\$-	\$ 1,141,909	\$ 834,424	\$	11,806	\$	-	\$ 846,230
22	2045	\$ 1,129,007	\$ 19,950	\$-	\$ 1,148,957	\$ 834,424	\$	11,806	\$	-	\$ 846,230
23	2046	\$ 1,136,125	\$ 20,232	\$-	\$ 1,156,357	\$ 834,424	\$	11,806	\$	-	\$ 846,230
TO	TAL	\$ 24,174,082	\$ 417,757	\$-	\$ 24,591,839	\$ 19,191,761	\$	271,530	\$	-	\$ 19,463,291

(1) Ad Valorem Property Taxes and Sales Taxes without redevelopment are assumed to remain constant over 23 years.

(2) Taxable sales with redevelopment are assumed to grow at a stabilized annual rate of 1.00%

(3) Property values with redevelopment are assumed to grow at a stabilized annual rate of 1.00%

(4) This jurisdiction receives 0.00% of the M&M Replacement Tax per Jackson County data.

(5) These cost-benefit estimates were made based on projections of sales, property values and current tax levies.

(6) This cost-benefit analysis shows estimates of certain applicable direct economic tax benefits from this project (excluding personal

property tax estimates) to the taxing jurisdiction and does not include indirect economic impacts nor other benefits from additional development outside of the project area and district.

				With Rede	evelop	oment		Without Redevelopment								
	Year	M&M Sales Tax Ad Valorem Taxes Replacement Tax					Total Benefit	M&M Sales Tax Ad Valorem Taxes Replacement						⁴⁾ Total Benefit		
1	2024	\$	371,797	\$ 11,322	\$	2,945	\$ 386,064	\$	397,345	\$	11,266	\$	2,916	\$	411,526	
2	2025	\$	467,572	\$ 11,322	\$	2,945	\$ 481,839	\$	397,345	\$	11,266	\$	2,916	\$	411,526	
3	2026	\$	511,991	\$ 15,351	\$	5,030	\$ 532,372	\$	397,345	\$	11,266	\$	2,916	\$	411,526	
4	2027	\$	515,919	\$ 16,840	\$	5,801	\$ 538,559	\$	397,345	\$	11,266	\$	2,916	\$	411,526	
5	2028	\$	519,886	\$ 17,065	\$	5,917	\$ 542,868	\$	397,345	\$	11,266	\$	2,916	\$	411,526	
6	2029	\$	523,893	\$ 17,065	\$	5,917	\$ 546,875	\$	397,345	\$	11,266	\$	2,916	\$	411,526	
7	2030	\$	527,939	\$ 17,295	\$	6,036	\$ 551,270	\$	397,345	\$	11,266	\$	2,916	\$	411,526	
8	2031	\$	532,027	\$ 17,295	\$	6,036	\$ 555,358	\$	397,345	\$	11,266	\$	2,916	\$	411,526	
9	2032	\$	536,155	\$ 17,529	\$	6,157	\$ 559,842	\$	397,345	\$	11,266	\$	2,916	\$	411,526	
10	2033	\$	540,325	\$ 17,529	\$	6,157	\$ 564,011	\$	397,345	\$	11,266	\$	2,916	\$	411,526	
11	2034	\$	544,536	\$ 17,768	\$	6,281	\$ 568,585	\$	397,345	\$	11,266	\$	2,916	\$	411,526	
12	2035	\$	548,789	\$ 17,768	\$	6,281	\$ 572,839	\$	397,345	\$	11,266	\$	2,916	\$	411,526	
13	2036	\$	553,085	\$ 18,012	\$	6,407	\$ 577,505	\$	397,345	\$	11,266	\$	2,916	\$	411,526	
14	2037	\$	557,424	\$ 18,012	\$	6,407	\$ 581,844	\$	397,345	\$	11,266	\$	2,916	\$	411,526	
15	2038	\$	561,806	\$ 18,261	\$	6,536	\$ 586,603	\$	397,345	\$	11,266	\$	2,916	\$	411,526	
16	2039	\$	566,232	\$ 18,261	\$	6,536	\$ 591,029	\$	397,345	\$	11,266	\$	2,916	\$	411,526	
17	2040	\$	570,702	\$ 18,515	\$	6,668	\$ 595,885	\$	397,345	\$	11,266	\$	2,916	\$	411,526	
18	2041	\$	575,217	\$ 18,515	\$	6,668	\$ 600,400	\$	397,345	\$	11,266	\$	2,916	\$	411,526	
19	2042	\$	579,777	\$ 18,774	\$	6,802	\$ 605,353	\$	397,345	\$	11,266	\$	2,916	\$	411,526	
20	2043	\$	584,383	\$ 18,774	\$	6,802	\$ 609,959	\$	397,345	\$	11,266	\$	2,916	\$	411,526	
21	2044	\$	589,035	\$ 19,038	\$	6,938	\$ 615,011	\$	397,345	\$	11,266	\$	2,916	\$	411,526	
22	2045	\$	593,733	\$ 19,038	\$	6,938	\$ 619,710	\$	397,345	\$	11,266	\$	2,916	\$	411,526	
23	2046	\$	598,479	\$ 19,307	\$	7,078	\$ 624,864	\$	397,345	\$	11,266	\$	2,916	\$	411,526	
TO	TAL	\$	12,470,700	\$ 398,659	\$	139,284	\$ 13,008,644	\$	9,138,934	\$	259,117	\$	67,058	\$	9,465,109	

(1) Ad Valorem Property Taxes and Sales Taxes without redevelopment are assumed to remain constant over 23 years.

(2) Taxable sales with redevelopment are assumed to grow at a stabilized annual rate of 1.00%

(3) Property values with redevelopment are assumed to grow at a stabilized annual rate of 1.00%

(4) This jurisdiction receives 10.49% of the M&M Replacement Tax per Jackson County data.

(5) These cost-benefit estimates were made based on projections of sales, property values and current tax levies.

(6) This cost-benefit analysis shows estimates of certain applicable direct economic tax benefits from this project (excluding personal

property tax estimates) to the taxing jurisdiction and does not include indirect economic impacts nor other benefits from additional

development outside of the project area and district.

			With Rede	velopment		Without Redevelopment								
				M&M			M&M							
	Year	Sales Tax	Ad Valorem Taxes	Replacement Tax ⁽⁴⁾	Total Benefit		Sales Tax	Α	d Valorem Taxes	Re	eplacement Tax ⁽⁴⁾		Total Benefit	
1	2024	\$ 1,256,673	\$ 586	\$ 105	\$ 1,257,365	\$	1,343,026	\$	580	\$	104	\$	1,343,711	
2	2025	\$ 1,682,123	\$ 586	\$ 105	\$ 1,682,815	\$	1,343,026	\$	580	\$	104	\$	1,343,711	
3	2026	\$ 1,896,601	\$ 1,001	\$ 180	\$ 1,897,782	\$	1,343,026	\$	580	\$	104	\$	1,343,711	
4	2027	\$ 1,915,567	\$ 1,155	\$ 208	\$ 1,916,929	\$	1,343,026	\$	580	\$	104	\$	1,343,711	
5	2028	\$ 1,934,723	\$ 1,178	\$ 212	\$ 1,936,112	\$	1,343,026	\$	580	\$	104	\$	1,343,711	
6	2029	\$ 1,954,070	\$ 1,178	\$ 212	\$ 1,955,460	\$	1,343,026	\$	580	\$	104	\$	1,343,711	
7	2030	\$ 1,973,611	\$ 1,201	\$ 216	\$ 1,975,028	\$	1,343,026	\$	580	\$	104	\$	1,343,711	
8	2031	\$ 1,993,347	\$ 1,201	\$ 216	\$ 1,994,764	\$	1,343,026	\$	580	\$	104	\$	1,343,711	
9	2032	\$ 2,013,280	\$ 1,226	\$ 220	\$ 2,014,726	\$	1,343,026	\$	580	\$	104	\$	1,343,711	
10	2033	\$ 2,033,413	\$ 1,226	\$ 220	\$ 2,034,859	\$	1,343,026	\$	580	\$	104	\$	1,343,711	
11	2034	\$ 2,053,747	\$ 1,250	\$ 225	\$ 2,055,222	\$	1,343,026	\$	580	\$	104	\$	1,343,711	
12	2035	\$ 2,074,285	\$ 1,250	\$ 225	\$ 2,075,760	\$	1,343,026	\$	580	\$	104	\$	1,343,711	
13	2036	\$ 2,095,028	\$ 1,275	\$ 229	\$ 2,096,532	\$	1,343,026	\$	580	\$	104	\$	1,343,711	
14	2037	\$ 2,115,978	\$ 1,275	\$ 229	\$ 2,117,483	\$	1,343,026	\$	580	\$	104	\$	1,343,711	
15	2038	\$ 2,137,138	\$ 1,301	\$ 234	\$ 2,138,673	\$	1,343,026	\$	580	\$	104	\$	1,343,711	
16	2039	\$ 2,158,509	\$ 1,301	\$ 234	\$ 2,160,044	\$	1,343,026	\$	580	\$	104	\$	1,343,711	
17	2040	\$ 2,180,094	\$ 1,327	\$ 239	\$ 2,181,660	\$	1,343,026	\$	580	\$	104	\$	1,343,711	
18	2041	\$ 2,201,895	\$ 1,327	\$ 239	\$ 2,203,461	\$	1,343,026	\$	580	\$	104	\$	1,343,711	
19	2042	\$ 2,223,914	\$ 1,354	\$ 243	\$ 2,225,511	\$	1,343,026	\$	580	\$	104	\$	1,343,711	
20	2043	\$ 2,246,153	\$ 1,354	\$ 243	\$ 2,247,750	\$	1,343,026	\$	580	\$	104	\$	1,343,711	
21	2044	\$ 2,268,615	\$ 1,381	\$ 248	\$ 2,270,244	\$	1,343,026	\$	580	\$	104	\$	1,343,711	
22	2045	\$ 2,291,301	\$ 1,381	\$ 248	\$ 2,292,930	\$	1,343,026	\$	580	\$	104	\$	1,343,711	
23	2046	\$ 2,314,214	\$ 1,409	\$ 253	\$ 2,315,876	\$	1,343,026	\$	580	\$	104	\$	1,343,711	
то	TAL	\$ 47,014,277	\$ 27,723	\$ 4,986	\$ 47,046,987	\$	30,889,596	\$	13,347	\$	2,401	\$	30,905,344	

(1) Ad Valorem Property Taxes and Sales Taxes without redevelopment are assumed to remain constant over 23 years.

(2) Taxable sales with redevelopment are assumed to grow at a stabilized annual rate of 1.00%

(3) Property values with redevelopment are assumed to grow at a stabilized annual rate of 1.00%

(4) This jurisdiction receives 0.38% of the M&M Replacement Tax per Jackson County data.

(5) These cost-benefit estimates were made based on projections of sales, property values and current tax levies.

(6) This cost-benefit analysis shows estimates of certain applicable direct economic tax benefits from this project (excluding personal

property tax estimates) to the taxing jurisdiction and does not include indirect economic impacts nor other benefits from additional development outside of the project area and district.

				With Rede	velop	ment		Without Redevelopment									
						M&M					M&M						
	Year	Sales Tax	Ad	Valorem Taxes	Rep	placement Tax ⁽⁴⁾	Total Benefit		Sales Tax	4	Ad Valorem Taxes	Re	placement Tax ⁽⁴⁾		Total Benefit		
1	2024	\$ -	\$	6,742	\$	664	\$ 7,406	\$	-	\$	6,708	\$	657	\$	7,366		
2	2025	\$ -	\$	6,742	\$	664	\$ 7,406	\$	-	\$	6,708	\$	657	\$	7,366		
3	2026	\$ -	\$	9,141	\$	1,134	\$ 10,275	\$	-	\$	6,708	\$	657	\$	7,366		
4	2027	\$ -	\$	10,028	\$	1,308	\$ 11,336	\$	-	\$	6,708	\$	657	\$	7,366		
5	2028	\$ -	\$	10,162	\$	1,334	\$ 11,496	\$	-	\$	6,708	\$	657	\$	7,366		
6	2029	\$ -	\$	10,162	\$	1,334	\$ 11,496	\$	-	\$	6,708	\$	657	\$	7,366		
7	2030	\$ -	\$	10,299	\$	1,361	\$ 11,660	\$	-	\$	6,708	\$	657	\$	7,366		
8	2031	\$ -	\$	10,299	\$	1,361	\$ 11,660	\$	-	\$	6,708	\$	657	\$	7,366		
9	2032	\$ -	\$	10,438	\$	1,389	\$ 11,827	\$	-	\$	6,708	\$	657	\$	7,366		
10	2033	\$ -	\$	10,438	\$	1,389	\$ 11,827	\$	-	\$	6,708	\$	657	\$	7,366		
11	2034	\$ -	\$	10,581	\$	1,416	\$ 11,997	\$	-	\$	6,708	\$	657	\$	7,366		
12	2035	\$ -	\$	10,581	\$	1,416	\$ 11,997	\$	-	\$	6,708	\$	657	\$	7,366		
13	2036	\$ -	\$	10,726	\$	1,445	\$ 12,171	\$	-	\$	6,708	\$	657	\$	7,366		
14	2037	\$ -	\$	10,726	\$	1,445	\$ 12,171	\$	-	\$	6,708	\$	657	\$	7,366		
15	2038	\$ -	\$	10,874	\$	1,474	\$ 12,348	\$	-	\$	6,708	\$	657	\$	7,366		
16	2039	\$ -	\$	10,874	\$	1,474	\$ 12,348	\$	-	\$	6,708	\$	657	\$	7,366		
17	2040	\$ -	\$	11,025	\$	1,504	\$ 12,529	\$	-	\$	6,708	\$	657	\$	7,366		
18	2041	\$ -	\$	11,025	\$	1,504	\$ 12,529	\$	-	\$	6,708	\$	657	\$	7,366		
19	2042	\$ -	\$	11,179	\$	1,534	\$ 12,713	\$	-	\$	6,708	\$	657	\$	7,366		
20	2043	\$ -	\$	11,179	\$	1,534	\$ 12,713	\$	-	\$	6,708	\$	657	\$	7,366		
21	2044	\$ -	\$	11,337	\$	1,565	\$ 12,901	\$	-	\$	6,708	\$	657	\$	7,366		
22	2045	\$ -	\$	11,337	\$	1,565	\$ 12,901	\$	-	\$	6,708	\$	657	\$	7,366		
23	2046	\$ -	\$	11,497	\$	1,596	\$ 13,093	\$	-	\$	6,708	\$	657	\$	7,366		
TO	TAL	\$ -	\$	237,389	\$	31,409	\$ 268,798	\$	-	\$	154,295	\$	15,122	\$	169,417		

(1) Ad Valorem Property Taxes and Sales Taxes without redevelopment are assumed to remain constant over 23 years.

(2) Taxable sales with redevelopment are assumed to grow at a stabilized annual rate of 1.00%

(3) Property values with redevelopment are assumed to grow at a stabilized annual rate of 1.00%

(4) This jurisdiction receives 2.37% of the M&M Replacement Tax per Jackson County data.

(5) These cost-benefit estimates were made based on projections of sales, property values and current tax levies.

(6) This cost-benefit analysis shows estimates of certain applicable direct economic tax benefits from this project (excluding personal property tax estimates) to the taxing jurisdiction and does not include indirect economic impacts nor other benefits from additional development outside of the project area and district.

				With Rede	velop	ment				Without Red	evel	opment	
						M&M						M&M	
	Year	Sales Tax	Ad	Valorem Taxes	Rep	placement Tax ⁽⁴⁾	Total Benefit	Sales Tax	Α	d Valorem Taxes	Re	placement Tax ⁽⁴⁾	Total Benefit
1	2024	\$ -	\$	2,094	\$	180	\$ 2,273	\$ -	\$	2,083	\$	178	\$ 2,261
2	2025	\$ -	\$	2,094	\$	180	\$ 2,273	\$ -	\$	2,083	\$	178	\$ 2,261
3	2026	\$ -	\$	2,839	\$	307	\$ 3,146	\$ -	\$	2,083	\$	178	\$ 2,261
4	2027	\$ -	\$	3,114	\$	354	\$ 3,468	\$ -	\$	2,083	\$	178	\$ 2,261
5	2028	\$ -	\$	3,156	\$	361	\$ 3,517	\$ -	\$	2,083	\$	178	\$ 2,261
6	2029	\$ -	\$	3,156	\$	361	\$ 3,517	\$ -	\$	2,083	\$	178	\$ 2,261
7	2030	\$ -	\$	3,198	\$	368	\$ 3,566	\$ -	\$	2,083	\$	178	\$ 2,261
8	2031	\$ -	\$	3,198	\$	368	\$ 3,566	\$ -	\$	2,083	\$	178	\$ 2,261
9	2032	\$ -	\$	3,242	\$	375	\$ 3,617	\$ -	\$	2,083	\$	178	\$ 2,261
10	2033	\$ -	\$	3,242	\$	375	\$ 3,617	\$ -	\$	2,083	\$	178	\$ 2,261
11	2034	\$ -	\$	3,286	\$	383	\$ 3,669	\$ -	\$	2,083	\$	178	\$ 2,261
12	2035	\$ -	\$	3,286	\$	383	\$ 3,669	\$ -	\$	2,083	\$	178	\$ 2,261
13	2036	\$ -	\$	3,331	\$	391	\$ 3,722	\$ -	\$	2,083	\$	178	\$ 2,261
14	2037	\$ -	\$	3,331	\$	391	\$ 3,722	\$ -	\$	2,083	\$	178	\$ 2,261
15	2038	\$ -	\$	3,377	\$	399	\$ 3,775	\$ -	\$	2,083	\$	178	\$ 2,261
16	2039	\$ -	\$	3,377	\$	399	\$ 3,775	\$ -	\$	2,083	\$	178	\$ 2,261
17	2040	\$ -	\$	3,424	\$	407	\$ 3,830	\$ -	\$	2,083	\$	178	\$ 2,261
18	2041	\$ -	\$	3,424	\$	407	\$ 3,830	\$ -	\$	2,083	\$	178	\$ 2,261
19	2042	\$ -	\$	3,472	\$	415	\$ 3,886	\$ -	\$	2,083	\$	178	\$ 2,261
20	2043	\$ -	\$	3,472	\$	415	\$ 3,886	\$ -	\$	2,083	\$	178	\$ 2,261
21	2044	\$ -	\$	3,521	\$	423	\$ 3,944	\$ -	\$	2,083	\$	178	\$ 2,261
22	2045	\$ -	\$	3,521	\$	423	\$ 3,944	\$ -	\$	2,083	\$	178	\$ 2,261
23	2046	\$ -	\$	3,570	\$	432	\$ 4,002	\$ -	\$	2,083	\$	178	\$ 2,261
TO	TAL	\$ -	\$	73,722	\$	8,493	\$ 82,215	\$ -	\$	47,917	\$	4,089	\$ 52,006

(1) Ad Valorem Property Taxes and Sales Taxes without redevelopment are assumed to remain constant over 23 years.

(2) Taxable sales with redevelopment are assumed to grow at a stabilized annual rate of 1.00%

(3) Property values with redevelopment are assumed to grow at a stabilized annual rate of 1.00%

(4) This jurisdiction receives 0.64% of the M&M Replacement Tax per Jackson County data.

(5) These cost-benefit estimates were made based on projections of sales, property values and current tax levies.

(a) This cost bareful calmaces were made based on projections of sales, property values and calmaces and calmaters.
 (b) This cost-benefit analysis shows estimates of certain applicable direct economic tax benefits from this project (excluding personal property tax estimates) to the taxing jurisdiction and does not include indirect economic impacts nor other benefits from additional

development outside of the project area and district.

					With Rede	velop	oment					Without Rec	level	opment	
							M&M							M&M	
	Year	:	Sales Tax	Ad	Valorem Taxes	Rep	placement Tax ⁽⁴⁾	Total Benefit		Sales Tax	Ad	Valorem Taxes	Re	placement Tax ⁽⁴⁾	Total Benefit
1	2024	\$	-	\$	1,295	\$	360	\$ 1,655	\$	-	\$	1,283	\$	356	\$ 1,639
2	2025	\$	-	\$	1,295	\$	360	\$ 1,655	\$	-	\$	1,283	\$	356	\$ 1,639
3	2026	\$	-	\$	2,213	\$	615	\$ 2,828	\$	-	\$	1,283	\$	356	\$ 1,639
4	2027	\$	-	\$	2,552	\$	709	\$ 3,261	\$	-	\$	1,283	\$	356	\$ 1,639
5	2028	\$	-	\$	2,603	\$	723	\$ 3,326	\$	-	\$	1,283	\$	356	\$ 1,639
6	2029	\$	-	\$	2,603	\$	723	\$ 3,326	\$	-	\$	1,283	\$	356	\$ 1,639
7	2030	\$	-	\$	2,655	\$	738	\$ 3,393	\$	-	\$	1,283	\$	356	\$ 1,639
8	2031	\$	-	\$	2,655	\$	738	\$ 3,393	\$	-	\$	1,283	\$	356	\$ 1,639
9	2032	\$	-	\$	2,709	\$	753	\$ 3,461	\$	-	\$	1,283	\$	356	\$ 1,639
10	2033	\$	-	\$	2,709	\$	753	\$ 3,461	\$	-	\$	1,283	\$	356	\$ 1,639
11	2034	\$	-	\$	2,763	\$	768	\$ 3,531	\$	-	\$	1,283	\$	356	\$ 1,639
12	2035	\$	-	\$	2,763	\$	768	\$ 3,531	\$	-	\$	1,283	\$	356	\$ 1,639
13	2036	\$	-	\$	2,819	\$	783	\$ 3,602		-	\$	1,283	\$	356	\$ 1,639
14	2037	\$	-	\$	2,819	\$	783	\$ 3,602	· ·	-	\$	1,283	\$	356	\$ 1,639
15	2038	\$	-	\$	2,875	\$	799	\$ 3,674	\$	-	\$	1,283	\$	356	\$ 1,639
16	2039	\$	-	\$	2,875	\$	799	\$ 3,674	\$	-	\$	1,283	\$	356	\$ 1,639
17	2040	\$	-	\$	2,933	\$	815	\$ 3,748	\$	-	\$	1,283	\$	356	\$ 1,639
18	2041	\$	-	\$	2,933	\$	815	\$ 3,748	\$	-	\$	1,283	\$	356	\$ 1,639
19	2042	\$	-	\$	2,992	\$	831	\$ 3,823	\$	-	\$	1,283	\$	356	\$ 1,639
20	2043	\$	-	\$	2,992	\$	831	\$ 3,823	\$	-	\$	1,283	\$	356	\$ 1,639
21	2044	\$	-	\$	3,052	\$	848	\$ 3,900	\$	-	\$	1,283	\$	356	\$ 1,639
22	2045	\$	-	\$	3,052	\$	848	\$ 3,900	\$	-	\$	1,283	\$	356	\$ 1,639
23	2046	\$	-	\$	3,113	\$	865	\$ 3,979	\$	-	\$	1,283	\$	356	\$ 1,639
TO	AL	\$	-	\$	61,269	\$	17,027	\$ 78,295	\$	-	\$	29,498	\$	8,198	\$ 37,695

(1) Ad Valorem Property Taxes and Sales Taxes without redevelopment are assumed to remain constant over 23 years.

(2) Taxable sales with redevelopment are assumed to grow at a stabilized annual rate of 1.00%

(3) Property values with redevelopment are assumed to grow at a stabilized annual rate of 1.00%

(4) This jurisdiction receives 1.28% of the M&M Replacement Tax per Jackson County data.

(5) These cost-benefit estimates were made based on projections of sales, property values and current tax levies.

 (a) This is consistent estimates were made based on projections of sales, property values and contract takenes.
 (b) This cost benefit analysis shows estimates of certain applicable direct economic tax benefits from this project (excluding personal property tax estimates) to the taxing jurisdiction and does not include indirect economic impacts nor other benefits from additional development outside of the project area and district.

				With Rede	velop	oment				Without Red	level	lopment	
						M&M						M&M	
	Year	Sales Tax	Ad	l Valorem Taxes	Rep	placement Tax ⁽⁴⁾	Total Benefit	Sales Tax	A	d Valorem Taxes	Re	placement Tax ⁽⁴⁾	Total Benefit
1	2024	\$ -	\$	3,943	\$	982	\$ 4,925	\$ -	\$	3,923	\$	973	\$ 4,896
2	2025	\$ -	\$	3,943	\$	982	\$ 4,925	\$ -	\$	3,923	\$	973	\$ 4,896
3	2026	\$ -	\$	5,346	\$	1,678	\$ 7,023	\$ -	\$	3,923	\$	973	\$ 4,896
4	2027	\$ -	\$	5,864	\$	1,935	\$ 7,799	\$ -	\$	3,923	\$	973	\$ 4,896
5	2028	\$ -	\$	5,942	\$	1,974	\$ 7,916	\$ -	\$	3,923	\$	973	\$ 4,896
6	2029	\$ -	\$	5,942	\$	1,974	\$ 7,916	\$ -	\$	3,923	\$	973	\$ 4,896
7	2030	\$ -	\$	6,022	\$	2,014	\$ 8,036	\$ -	\$	3,923	\$	973	\$ 4,896
8	2031	\$ -	\$	6,022	\$	2,014	\$ 8,036	\$ -	\$	3,923	\$	973	\$ 4,896
9	2032	\$ -	\$	6,104	\$	2,054	\$ 8,158	\$ -	\$	3,923	\$	973	\$ 4,896
10	2033	\$ -	\$	6,104	\$	2,054	\$ 8,158	\$ -	\$	3,923	\$	973	\$ 4,896
11	2034	\$ -	\$	6,187	\$	2,095	\$ 8,282	\$ -	\$	3,923	\$	973	\$ 4,896
12	2035	\$ -	\$	6,187	\$	2,095	\$ 8,282	\$ -	\$	3,923	\$	973	\$ 4,896
13	2036	\$ -	\$	6,272	\$	2,137	\$ 8,410	\$ -	\$	3,923	\$	973	\$ 4,896
14	2037	\$ -	\$	6,272	\$	2,137	\$ 8,410	\$ -	\$	3,923	\$	973	\$ 4,896
15	2038	\$ -	\$	6,359	\$	2,180	\$ 8,539	\$ -	\$	3,923	\$	973	\$ 4,896
16	2039	\$ -	\$	6,359	\$	2,180	\$ 8,539	\$ -	\$	3,923	\$	973	\$ 4,896
17	2040	\$ -	\$	6,447	\$	2,224	\$ 8,671	\$ -	\$	3,923	\$	973	\$ 4,896
18	2041	\$ -	\$	6,447	\$	2,224	\$ 8,671	\$ -	\$	3,923	\$	973	\$ 4,896
19	2042	\$ -	\$	6,537	\$	2,269	\$ 8,806	\$ -	\$	3,923	\$	973	\$ 4,896
20	2043	\$ -	\$	6,537	\$	2,269	\$ 8,806	\$ -	\$	3,923	\$	973	\$ 4,896
21	2044	\$ -	\$	6,629	\$	2,314	\$ 8,944	\$ -	\$	3,923	\$	973	\$ 4,896
22	2045	\$ -	\$	6,629	\$	2,314	\$ 8,944	\$ -	\$	3,923	\$	973	\$ 4,896
23	2046	\$ -	\$	6,723	\$	2,361	\$ 9,084	\$ -	\$	3,923	\$	973	\$ 4,896
TO	TAL	\$ -	\$	138,819	\$	46,462	\$ 185,281	\$ -	\$	90,228	\$	22,369	\$ 112,597

(1) Ad Valorem Property Taxes and Sales Taxes without redevelopment are assumed to remain constant over 23 years.

(2) Taxable sales with redevelopment are assumed to grow at a stabilized annual rate of 1.00%

(3) Property values with redevelopment are assumed to grow at a stabilized annual rate of 1.00%

(4) This jurisdiction receives 3.50% of the M&M Replacement Tax per Jackson County data.

(5) These cost-benefit estimates were made based on projections of sales, property values and current tax levies.

(6) This cost-benefit analysis shows estimates of certain applicable direct economic tax benefits from this project (excluding personal property tax estimates) to the taxing jurisdiction and does not include indirect economic impacts nor other benefits from additional development outside of the project area and district.

				With Rede	velop	oment				Without Rec	level	opment	
						M&M						M&M	
	Year	Sales Tax	Ad	Valorem Taxes	Rep	placement Tax ⁽⁴⁾	Total Benefit	Sales Tax	Α	d Valorem Taxes	Re	placement Tax ⁽⁴⁾	Total Benefit
1	2024	\$ -	\$	105,701	\$	727	\$ 106,429	\$ -	\$	105,175	\$	720	\$ 105,895
2	2025	\$ -	\$	105,701	\$	727	\$ 106,429	\$ -	\$	105,175	\$	720	\$ 105,895
3	2026	\$ -	\$	143,314	\$	1,242	\$ 144,557	\$ -	\$	105,175	\$	720	\$ 105,895
4	2027	\$ -	\$	157,211	\$	1,433	\$ 158,644	\$ -	\$	105,175	\$	720	\$ 105,895
5	2028	\$ -	\$	159,314	\$	1,462	\$ 160,776	\$ -	\$	105,175	\$	720	\$ 105,895
6	2029	\$ -	\$	159,314	\$	1,462	\$ 160,776	\$ -	\$	105,175	\$	720	\$ 105,895
7	2030	\$ -	\$	161,460	\$	1,491	\$ 162,951	\$ -	\$	105,175	\$	720	\$ 105,895
8	2031	\$ -	\$	161,460	\$	1,491	\$ 162,951	\$ -	\$	105,175	\$	720	\$ 105,895
9	2032	\$ -	\$	163,648	\$	1,521	\$ 165,169	\$ -	\$	105,175	\$	720	\$ 105,895
10	2033	\$ -	\$	163,648	\$	1,521	\$ 165,169	\$ -	\$	105,175	\$	720	\$ 105,895
11	2034	\$ -	\$	165,880	\$	1,552	\$ 167,432	\$ -	\$	105,175	\$	720	\$ 105,895
12	2035	\$ -	\$	165,880	\$	1,552	\$ 167,432	\$ -	\$	105,175	\$	720	\$ 105,895
13	2036	\$ -	\$	168,157	\$	1,583	\$ 169,740	\$ -	\$	105,175	\$	720	\$ 105,895
14	2037	\$ -	\$	168,157	\$	1,583	\$ 169,740	\$ -	\$	105,175	\$	720	\$ 105,895
15	2038	\$ -	\$	170,480	\$	1,615	\$ 172,095	\$ -	\$	105,175	\$	720	\$ 105,895
16	2039	\$ -	\$	170,480	\$	1,615	\$ 172,095	\$ -	\$	105,175	\$	720	\$ 105,895
17	2040	\$ -	\$	172,850	\$	1,647	\$ 174,497	\$ -	\$	105,175	\$	720	\$ 105,895
18	2041	\$ -	\$	172,850	\$	1,647	\$ 174,497	\$ -	\$	105,175	\$	720	\$ 105,895
19	2042	\$ -	\$	175,267	\$	1,680	\$ 176,947	\$ -	\$	105,175	\$	720	\$ 105,895
20	2043	\$ -	\$	175,267	\$	1,680	\$ 176,947	\$ -	\$	105,175	\$	720	\$ 105,895
21	2044	\$ -	\$	177,733	\$	1,714	\$ 179,447	\$ -	\$	105,175	\$	720	\$ 105,895
22	2045	\$ -	\$	177,733	\$	1,714	\$ 179,447	\$ -	\$	105,175	\$	720	\$ 105,895
23	2046	\$ -	\$	180,249	\$	1,748	\$ 181,997	\$ -	\$	105,175	\$	720	\$ 105,895
TO	TAL	\$ -	\$	3,721,757	\$	34,405	\$ 3,756,162	\$ -	\$	2,419,031	\$	16,564	\$ 2,435,595

(1) Ad Valorem Property Taxes and Sales Taxes without redevelopment are assumed to remain constant over 23 years.

(2) Taxable sales with redevelopment are assumed to grow at a stabilized annual rate of 1.00%

(3) Property values with redevelopment are assumed to grow at a stabilized annual rate of 1.00%

(4) This jurisdiction receives 2.59% of the M&M Replacement Tax per Jackson County data.

(5) These cost-benefit estimates were made based on projections of sales, property values and current tax levies.

(6) This cost-benefit analysis shows estimates of certain applicable direct economic tax benefits from this project (excluding personal property tax estimates) to the taxing jurisdiction and does not include indirect economic impacts nor other benefits from additional development outside of the project area and district.

			With Red	evelopm	ent				Without Red	deve	lopment	
					M&M	Total					M&M	
	Year	Sales Tax	Ad Valorem Taxes	Repla	icement Tax ⁽⁴⁾	Benefit	Sales Tax	Α	d Valorem Taxes	Re	eplacement Tax ⁽⁴⁾	Total Benefit
1	2024	\$ 37,180	\$ -	\$	-	\$ 37,180	\$ 39,734	\$	-	\$	-	\$ 39,734
2	2025	\$ 44,751	\$-	\$	-	\$ 44,751	\$ 39,734	\$	-	\$	-	\$ 39,734
3	2026	\$ 47,923	\$-	\$	-	\$ 47,923	\$ 39,734	\$	-	\$	-	\$ 39,734
4	2027	\$ 48,204	\$-	\$	-	\$ 48,204	\$ 39,734	\$	-	\$	-	\$ 39,734
5	2028	\$ 48,487	\$-	\$	-	\$ 48,487	\$ 39,734	\$	-	\$	-	\$ 39,734
6	2029	\$ 48,774	\$-	\$	-	\$ 48,774	\$ 39,734	\$	-	\$	-	\$ 39,734
7	2030	\$ 49,063	\$-	\$	-	\$ 49,063	\$ 39,734	\$	-	\$	-	\$ 39,734
8	2031	\$ 49,355	\$-	\$	-	\$ 49,355	\$ 39,734	\$	-	\$	-	\$ 39,734
9	2032	\$ 49,650	\$-	\$	-	\$ 49,650	\$ 39,734	\$	-	\$	-	\$ 39,734
10	2033	\$ 49,947	\$-	\$	-	\$ 49,947	\$ 39,734	\$	-	\$	-	\$ 39,734
11	2034	\$ 50,248	\$-	\$	-	\$ 50,248	\$ 39,734	\$	-	\$	-	\$ 39,734
12	2035	\$ 50,552	\$-	\$	-	\$ 50,552	\$ 39,734	\$	-	\$	-	\$ 39,734
13	2036	\$ 50,859	\$-	\$	-	\$ 50,859	\$ 39,734	\$	-	\$	-	\$ 39,734
14	2037	\$ 51,169	\$-	\$	-	\$ 51,169	\$ 39,734	\$	-	\$	-	\$ 39,734
15	2038	\$ 51,482	\$-	\$	-	\$ 51,482	\$ 39,734	\$	-	\$	-	\$ 39,734
16	2039	\$ 51,798	\$-	\$	-	\$ 51,798	\$ 39,734	\$	-	\$	-	\$ 39,734
17	2040	\$ 52,117	\$-	\$	-	\$ 52,117	\$ 39,734	\$	-	\$	-	\$ 39,734
18	2041	\$ 52,440	\$-	\$	-	\$ 52,440	\$ 39,734	\$	-	\$	-	\$ 39,734
19	2042	\$ 52,765	\$-	\$	-	\$ 52,765	\$ 39,734	\$	-	\$	-	\$ 39,734
20	2043	\$ 53,094	\$-	\$	-	\$ 53,094	\$ 39,734	\$	-	\$	-	\$ 39,734
21	2044	\$ 53,427	\$ -	\$	-	\$ 53,427	\$ 39,734	\$	-	\$	-	\$ 39,734
22	2045	\$ 53,762	\$ -	\$	-	\$ 53,762	\$ 39,734	\$	-	\$	-	\$ 39,734
23	2046	\$ 54,101	\$ -	\$	-	\$ 54,101	\$ 39,734	\$	-	\$	-	\$ 39,734
TO	TAL	\$ 1,151,147	\$-	\$	-	\$ 1,151,147	\$ 913,893	\$	-	\$	-	\$ 913,893

(1) Ad Valorem Property Taxes and Sales Taxes without redevelopment are assumed to remain constant over 23 years.

(2) Taxable sales with redevelopment are assumed to grow at a stabilized annual rate of 1.00%

(3) Property values with redevelopment are assumed to grow at a stabilized annual rate of 1.00%

(4) This jurisdiction receives 0.00% of the M&M Replacement Tax per Jackson County data.

(5) These cost-benefit estimates were made based on projections of sales, property values and current tax levies.

 (a) This is consistent estimates were made based on projections of sales, property values and contract takenes.
 (b) This cost benefit analysis shows estimates of certain applicable direct economic tax benefits from this project (excluding personal property tax estimates) to the taxing jurisdiction and does not include indirect economic impacts nor other benefits from additional development outside of the project area and district.

Tax Increment Financing Commission of Independence, Missouri

<u>TIF COMMISSION ROSTER</u> for the Hub Drive Tax Increment Financing Redevelopment Plan Public Hearing Opened May 4, 2023

City Appointees

Ron Bruch Martin Kuny Daniel Martin John Szturo Vacancy Vacancy

County Appointees

Caleb Clifford Charlie Franklin

Independence School District Appointees

Greg Finke Blake Roberson

Other Taxing Jurisdictions Appointee (from Mid Continent Public Library)

Aaron Mason

Tax Increment Financing Commission of Independence, Missouri 111 E. Maple Ave. Independence, MO 64050

Notice of Public Hearing relating to the Hub Drive Tax Increment Financing Redevelopment Plan and Project

To: Taxing Districts (Distribution List attached) Date: March 16, 2023

Pursuant to Section 99.830 of the Revised Statutes of Missouri, you are hereby notified that the Tax Increment Financing Commission of Independence, Missouri (the "Commission"), will hold a public hearing at 6:00 p.m. on May 4, 2023, at Independence City Hall, 111 E. Maple Avenue, Independence, MO 64050, to consider the Hub Drive Tax Increment Financing Redevelopment Plan (the "Redevelopment Plan"), the designation of the proposed redevelopment area (the "Redevelopment Area"), and the adoption of the redevelopment project described in the Redevelopment Plan (the "Redevelopment Project").

The proposed Redevelopment Area, which contains approximately 16 acres, is located at the intersection of East 23rd Street and Hub Drive in Independence, Missouri. The Redevelopment Area is generally bounded by East 23rd Street to the north, Hub Drive and related right of way to the east, East 25th Street to the south, and a residential subdivision and commercial lot to the west.

The Redevelopment Plan calls for one Redevelopment Project which seeks to eliminate blight, implement certain private improvements and public infrastructure improvements, increase property values, create economic stability and implement the Comprehensive Plan of the City. The primary purpose of the Redevelopment Project is to remodel and/or tear down portions of blighted buildings and redevelop the Redevelopment Area into a remodeled and newly constructed grocery-anchored shopping center development for continued use for retail and other commercial purposes. Under the Redevelopment Plan, tax increment financing revenues will be collected to fund reimbursable project costs associated with certain of the improvements. The Redevelopment Plan requires a 50% surplus of payments in lieu of taxes for distribution to the taxing districts in each year.

A copy of the Redevelopment Plan, including a legal description and a map of the proposed Redevelopment Area and the Redevelopment Project, is on file with the office of the City Clerk at Independence City Hall, address listed above, and may be reviewed by any interested party during business hours. A cost-benefit analysis, showing the effects of the Redevelopment Plan on each taxing jurisdiction, is on file with the Redevelopment Plan. Copies of the Redevelopment Plan and cost-benefit analysis may also be obtained by emailing a request to Tom Scannell, Community Development Director at tscannell@indepmo.org. All taxing districts receiving this notice are invited to attend the hearing and/or to submit comments to the Commission (at the office of the City Clerk) prior to the date of the hearing. ALL INTERESTED PARTIES SHALL BE GIVEN AN OPPORTUNITY TO BE HEARD AT THE PUBLIC HEARING.

DISTRIBUTION LIST

City Manager City of Independence 111 E. Maple Ave. Independence, MO 64050

Assessment Department Director Truman Courthouse 112 W. Lexington 1st Floor Independence, MO 64050

Independence School District Superintendent 201 N. Forest Ave Independence, MO 64050

Metropolitan Community College Chancellor 3200 Broadway Kansas City, MO 64111

The Kansas City Zoological District Chair of the Board of Directors 6800 Zoo Drive Kansas City, MO 64132

Missouri Department of Economic Development Director P.O. Box 1157 Jefferson City, MO 65102-1157

Missouri Director of Revenue County Tax Section Merchants/Manufacturers Replacement Tax Fund P.O. Box 453 Jefferson City, MO 65102-0453

Missouri Department of Revenue Tax Administration Bureau P.O. Box 475 Jefferson City, MO 65105-0475 Jackson County County Executive 415 E. 12th Street Kansas City, MO 64106

Collection Department Director Truman Courthouse 112 W. Lexington Suite 114 Independence, MO 64050

Mid Continent Public Library Director 15616 E. Highway 24 Independence, MO 64050-2057

Jackson County Community Mental Health Executive Director 1627 Main Street, Suite 500 Kansas City, MO 64108

Jackson County Board of Disabled Services Executive Director 8511 Hillcrest Road, Suite 300 Kansas City, MO 64138

State Tax Commission of Missouri P.O. Box 146 Jefferson City, MO 65102-0146

Missouri Director of Revenue County Tax Section State Blind Pension Fund P.O. Box 453 Jefferson City, MO 65102-0453

Missouri Department of Revenue By email at: <u>localgov@dor.mo.gov</u>

USPS Manifest Mailing System


USPS Manifest Mail	ing System						Page	
Mailer's Name & Addr Gilmore & Bell, P.C.		Permit	Numbe	г		MAC Ver. Nurr Transtream	nber	
2405 Grand Blvd., Suite 110	0	Sequen	ce Nun	nber		Class of Mail		
Kansas City, MO 64108-25	21	7-7243				Mixed		
Article #/ Piece ID Shipper Ref#	Addressee Name Delivery Address		ES Type	Postage	ES Fee	Insurance Amount	Due/ Sender	Total Charge
9414814902829730014873	Metropolitan Community	College		0.600				6.85
10967	3200 Broadway.		ERR		2.10			
NDEP HUB TIF TX JUR	Kansas City, MO 64111		С		4.15			
9414814902829730014880	Mid-Continent Public Lib:	ary		0.600				6.85
10988	15616 E 24 Highway,	,	ERR		2.10			
INDEP HUB TIF TX JUR	Independence, MO 6405	0	С		4.15			
9414814902829730014897	Jackson County Community	Merital Health		0.600				6.85
10989	1627 Main Street, Suite 500		ERR		2.10			
INDEP HUB TIF TX JUR	Kansas City, MO 64108		C		4.15			
	Jackson County Board of Disabl	ed Sendres		0.600				6.85
9414814902829730014903 10990	6511 Hilcrest Rd., Suite 300		ERR	0,000	2.10			
INDEP HUB TIF TX JUR	Kansas City, MO 64138		¢		4.15			
				0.600				6.85
9414814902829730014910	Missouri Director of Revi	enu e	500	0.600	2.10			0.00
10991	P.O. Box 453	^	ERR C		4.15			
INDEP HUB TIF TX JUR	Jefferson City, MO 6510	4	C					
9414614902829730014927	The Kansas City Zoologi	cal District		0.600	2.10			6.85
10992	6800 Zoo Drive,		ERR		2.10 4,15			
INDEP HUB TIF TX JUR	Kansas City, MO 64132		¢		4,15			
9414814902829730014934	Independence School Di	strict		0.600				6.85
9414614902828730014934 10993	201 N. Forest Ave .	Gurut	ERR	0.000	2.10			
INDEP HUB TIF TX JUR	Independence, MO 6405	0	C		4,15			
9414814902829730014941	Jackson County Courtho	458		0.600				6.85
10994	415 E 12th Street	~~~	ERR	0.000	2.10			
INDEP HUB TIF TX JUR	Kansas City, MO 64106		C		4.15			
A 4 4 4 4 4 4 9 9 9 9 9 7 9 9 7 9 9 7 9 9 7 9 9 7 9 9 7 9 9 7 9 9 7 9 9 7 9 9 7 9 7 9 7 9 7 9 7 9 7 9 7 9 7 9 7	Citrofindenande			0.600				6.85
9414814902829730014958 10996	City of Independence 111 E. Maple Ave.		ERR	0.000	2.10			_ /
INDEP HUB TIF TX JUR	Independence, MO 6405	50	C		4.15			
Page Totals	9			5.40	56.25			61.6
-				5.40	56.25			61,6
Cumulative Totals	9			0.40	00.20			ψ1.Ψ



Page 1

USPS Manifest Mailing System

USPS Marmest Ma	ining System					i uge z	
Mailer's Name & Add Gilmore & Bell, P.C.		Permit Numbe	ſ		MAC Ver. Nun Transtream	nber	
2405 Grand Blvd., Suite 11	100	Sequence Nur	nber		Class of Mail		
Kansas City, MO 64108-2	521	7-7243			Mixed		
Article #/ Piece ID Shipper Ref#	Addressee Name Delivery Address	ES Typ e	Postage	ES Fee	Insurance Amount	Due/ Sender	Total Charge
9414814902829730014965	Assessment Department		0.600				6.85
10996 INDEP HUB TIF TX JUR	112 W. Lexington, 1st Floor Independence, MO 64050	ERR C		2.10 4.15			
9414814902829730014972	Missouri Department of Economic D) evelopment	0.600				6.85
10997	P.O. Box 1157,	ERR		2.10			
INDEP HUB TIF TX JUR	Jefferson City, MO 65102	с		4.15			
9414814902829730014989	Missour Errector of Revenue/Coun		0.600				6.86
10998	P.O. Box 453,	ERR		2.10			
INDEP HUB TIF TX JUR	Jefferson City, MO 65102	с		4.15			
9414814902829730014996	Missouri Department of Re		0.600				6.85
10999	P.O. Box 475,	ERR		2.10			
INDEP HUB TIF TX JUR	Jefferson City, MO 65105	с		4.15			
9414814902829730015009	Collection Department		0.600				6.85
11000	112 W. Lexington, Suite 114	ERR		2.10			
INDEP HUB TIF TX JUR	Independence, MO 64050	c c		4.15			
9414814902829730015016	State Tax Commission of		0.600				6.85
11001	P O. Box 146,	ERR		2.10			
INDEP HUB TIF TX JUR	Jefferson City, MO 65102	c		4.15			



Page 2



9414 8149 0282 9730 0148 73

Chancellor Metropolitan Community College 3200 Broadway Kansas City, MO 64111


Shipper Ref: II Reference 1: 6



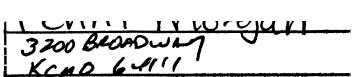
Gilmore&BellPCMailroom:

The following is the delivery information for Certified Mail[™]/RRE item number 9414 8149 0282 9730 0148 73. Our records indicate that this item was delivered on 03/20/2023 at 01:33 p.m. in KANSAS CITY, MO 64111. The scanned image of the recipient information is provided below.

Signature of Recipient :



Address of Recipient :



Thank you for selecting the Postal Service for your mailing needs. If you require additional assistance, please contact your local post office or Postal Service representative.

Sincerely, United States Postal Service



9414 8149 0282 9730 0148 80

Director Mid-Continent Public Library 15616 E. 24 Highway Independence, MO 64050

Shipper Ref: Reference 1:



Gilmore&BellPCMailroom:

The following is the delivery information for Certified Mail[™]/RRE item number 9414 8149 0282 9730 0148 80. Our records indicate that this item was delivered on 03/18/2023 at 11:22 a.m. in INDEPENDENCE, MO 64050. The scanned image of the recipient information is provided below.

Signature of Recipient :

1886

2N JILE 70

Address of Recipient :

VG TROM 24

Thank you for selecting the Postal Service for your mailing needs. If you require additional assistance, please contact your local post office or Postal Service representative.

Sincerely, United States Postal Service



9414 8149 0282 9730 0148 97

Executive Director Jackson County Community Mental Health 1627 Main Street Suite 500 Kansas City, MO 64108

Shipper Ref: INI Reference 1: 60



Gilmore&BellPCMailroom:

The following is the delivery information for Certified Mail[™]/RRE item number 9414 8149 0282 9730 0148 97. Our records indicate that this item was delivered on 03/24/2023 at 02:55 p.m. in KANSAS CITY, MO 64108. The scanned image of the recipient information is provided below.

Signature of Recipient :

Address of Recipient :

766 16201

Thank you for selecting the Postal Service for your mailing needs. If you require additional assistance, please contact your local post office or Postal Service representative.

Sincerely, United States Postal Service



9414 8149 0282 9730 0149 03

Executive Director Jackson County Board of Disabled Services 8511 Hillcrest Rd. Suite 300 Kansas City, MO 64138

Shipper Ref: INDE Reference 1: 6003



Gilmore&BellPCMailroom:

The following is the delivery information for Certified Mail[™]/RRE item number 9414 8149 0282 9730 0149 03. Our records indicate that this item was delivered on 03/20/2023 at 01:28 p.m. in KANSAS CITY, MO 64138. The scanned image of the recipient information is provided below.

Signature of Recipient :

, -

Address of Recipient :

5511A1 RC

Thank you for selecting the Postal Service for your mailing needs. If you require additional assistance, please contact your local post office or Postal Service representative.

Sincerely, United States Postal Service



9414 8149 0282 9730 0149 10

County Tax Section/State Blind Pension Fund Missouri Director of Revenue P.O. Box 453 Jefferson City, MO 65102

Shipper Ref: IND Reference 1: 600



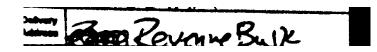
Gilmore&BellPCMailroom:

The following is the delivery information for Certified Mail[™]/RRE item number 9414 8149 0282 9730 0149 10. Our records indicate that this item was delivered on 03/20/2023 at 12:32 p.m. in JEFFERSON CITY, MO 65105. The scanned image of the recipient information is provided below.

Signature of Recipient :

usb Gann

Address of Recipient :



Thank you for selecting the Postal Service for your mailing needs. If you require additional assistance, please contact your local post office or Postal Service representative.

Sincerely, United States Postal Service



9414 8149 0282 9730 0149 27

Chair of the Board of Directors The Kansas City Zoological District 6800 Zoo Drive Kansas City, MO 64132

Shipper Ref: Reference 1:



9414 8149 0282 9730 0149 34

Superintendent Independence School District 201 N. Forest Ave. Independence, MO 64050

Shipper Ref: Reference 1:



9414 8149 0282 9730 0149 41

County Executive Jackson County Courthouse 415 E. 12th Street Kansas City, MO 64106

Shipper Ref: INI Reference 1: 60



Gilmore&BellPCMailroom:

The following is the delivery information for Certified Mail[™]/RRE item number 9414 8149 0282 9730 0149 41. Our records indicate that this item was delivered on 03/20/2023 at 01:54 p.m. in KANSAS CITY, MO 64106. The scanned image of the recipient information is provided below.

Signature of Recipient :



Address of Recipient :

Thank you for selecting the Postal Service for your mailing needs. If you require additional assistance, please contact your local post office or Postal Service representative.

Sincerely, United States Postal Service



9414 8149 0282 9730 0149 58

City Manager City of Independence 111 E. Maple Ave. Independence, MO 64050

Shipper Ref: Reference 1:



Gilmore&BellPCMailroom:

The following is the delivery information for Certified Mail[™]/RRE item number 9414 8149 0282 9730 0149 58. Our records indicate that this item was delivered on 03/18/2023 at 04:41 p.m. in INDEPENDENCE, MO 64050. The scanned image of the recipient information is provided below.

Signature of Recipient :

	Delivery Section	
X	Kenny James	
Printed Name	Kannet	

E MAPLE AVE

Address of Recipient :

Thank you for selecting the Postal Service for your mailing needs.	If you require additional assistance,
please contact your local post office or Postal Service representativ	ve.

Sincerely, United States Postal Service

The customer reference number shown below is not validated or endorsed by the United States Postal Service. It is solely for customer use.

Delivery

Address



9414 8149 0282 9730 0149 65

Assessment Department 112 W. Lexington 1st Floor Independence, MO 64050

Shipper Ref: Reference 1:



Gilmore&BellPCMailroom:

The following is the delivery information for Certified Mail[™]/RRE item number 9414 8149 0282 9730 0149 65. Our records indicate that this item was delivered on 03/20/2023 at 11:00 a.m. in INDEPENDENCE, MO 64050. The scanned image of the recipient information is provided below.

Signature of Recipient :

/ _

Address of Recipient :

12 ~ Eexivgton

Thank you for selecting the Postal Service for your mailing needs. If you require additional assistance, please contact your local post office or Postal Service representative.

Sincerely, United States Postal Service



9414 8149 0282 9730 0149 72

Director Missouri Department of Economic Development P.O. Box 1157 Jefferson City, MO 65102

Shipper Ref: INDER Reference 1: 60032



Gilmore&BellPCMailroom:

The following is the delivery information for Certified Mail[™]/RRE item number 9414 8149 0282 9730 0149 72. Our records indicate that this item was delivered on 03/21/2023 at 06:23 a.m. in JEFFERSON CITY, MO 65102. The scanned image of the recipient information is provided below.

Signature of Recipient :

Derivery Bection

Address of Recipient :

Thank you for selecting the Postal Service for your mailing needs. If you require additional assistance, please contact your local post office or Postal Service representative.

~ 1.5

Sincerely, United States Postal Service



9414 8149 0282 9730 0149 89

Merchants/Manufacturers Replacement Tax Fund Missouri Director of Revenue/County Tax Section P.O. Box 453 Jefferson City, MO 65102

Shipper Ref: IN Reference 1: 6



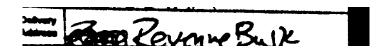
Gilmore&BellPCMailroom:

The following is the delivery information for Certified Mail[™]/RRE item number 9414 8149 0282 9730 0149 89. Our records indicate that this item was delivered on 03/20/2023 at 12:32 p.m. in JEFFERSON CITY, MO 65105. The scanned image of the recipient information is provided below.

Signature of Recipient :

usb Gann

Address of Recipient :



Thank you for selecting the Postal Service for your mailing needs. If you require additional assistance, please contact your local post office or Postal Service representative.

Sincerely, United States Postal Service



9414 8149 0282 9730 0149 96

Tax Administration Bureau Missouri Department of Revenue P.O. Box 475 Jefferson City, MO 65105

Shipper Ref: II Reference 1: 6



Gilmore&BellPCMailroom:

The following is the delivery information for Certified Mail[™]/RRE item number 9414 8149 0282 9730 0149 96. Our records indicate that this item was delivered on 03/20/2023 at 10:21 a.m. in JEFFERSON CITY, MO 65105. The scanned image of the recipient information is provided below.

Signature of Recipient :

Signature	ANIDI
Printed	Jacob Gann

Revenue Bulk

Address of Recipient :

Thank you for selecting the Postal Service for your mailing needs. If you require additional assistance, please contact your local post office or Postal Service representative.

Sincerely, United States Postal Service



9414 8149 0282 9730 0150 09

Collection Department 112 W. Lexington Suite 114 Independence, MO 64050

Shipper Ref: Reference 1:



Gilmore&BellPCMailroom:

The following is the delivery information for Certified Mail[™]/RRE item number 9414 8149 0282 9730 0150 09. Our records indicate that this item was delivered on 03/20/2023 at 11:00 a.m. in INDEPENDENCE, MO 64050. The scanned image of the recipient information is provided below.

Signature of Recipient :

/ _

Address of Recipient :

Lexivaton

Thank you for selecting the Postal Service for your mailing needs. If you require additional assistance, please contact your local post office or Postal Service representative.

Sincerely, United States Postal Service

Mailroom Gilmore & Bell, P.C. 2405 Grand Blvd., Suite 1100 Kansas City, MO 64108-2521



9414 8149 0282 9730 0150 16

State Tax Commission of Missouri P.O. Box 146 Jefferson City, MO 65102

Shipper Ref: IN Reference 1: 60

INDEP HUB TIF TX JUR 600325.20572



Date Produced: 03/27/2023

Gilmore&BellPCMailroom:

The following is the delivery information for Certified Mail[™]/RRE item number 9414 8149 0282 9730 0150 16. Our records indicate that this item was delivered on 03/21/2023 at 06:57 a.m. in JEFFERSON CITY, MO 65102. The scanned image of the recipient information is provided below.

Signature of Recipient :

_	Convert section
X	Haven Hickory)
Printed Name	

en 146

Address of Recipient :

Thank you for selecting the Postal Service for your mailing needs. If you require additional assistance, please contact your local post office or Postal Service representative.

Sincerely, United States Postal Service

The customer reference number shown below is not validated or endorsed by the United States Postal Service. It is solely for customer use.

DOR Team -

See attached for a copy of the notice to taxing jurisdictions for a public hearing regarding the Hub Drive Tax Increment Financing Redevelopment Plan and Project.

Thanks.

David Martin | Gilmore & Bell, P.C.

2405 Grand Boulevard | Suite 1100 Kansas City, MO | 64108 Direct: (816) 218-7578 | Fax: (816) 221-1018 <u>dmartin@gilmorebell.com</u>

THE EXAMINER

AFFIDAVIT OF PUBLICATION

Notice ID: 1AjjpxorU6Q61s6eHkyU Independence HUB TIF - 600325.20572

AFFIDAVIT OF PUBLICATION: #996750 STATE OF MISSOURI, COUNTY OF JACKSON, SS: Faythe King

I, Faythe King, of lawful age, being duly sworn upon oath, deposes and says that I am the Authorized Agent of Examiner, a publication that is a "legal newspaper" as that phrase is defined for the city of Indepenence, for the County of Jackson, in the state of Missouri, that this affidavit is Page 1 of 2 with the full text of the sworn-to notice set forth on the pages that follow, and that the attachment hereto contains the correct copy of what was published in said legal newspaper in consecutive issues on the following dates:

7 Apr 2023

Authorized Ag

Notary, State of MN, County of Redwood Commission expires January 31, 2025

Printer's Fee: \$206.80



See Proof on Next Page

Tax Increment Financing Commission of Independence, Missouri Notice of Public Hearing relating to the Hub Drive Tax Increment Financing Plan and Notice of Request for Redevelopment Project Proposals

Pursuant to Section 99.830 of the Revised Statutes of Missouri, you are hereby notified that the Tax Increment Financing Commission of Independence, Missouri (the "Commission") will hold a public hearing at 6:00 p.m. on May 4, 2023 to consider approval of the Hub Drive Tax Increment Financing Redevelopment Plan (the "Redevelopment Plan"), the designation of the proposed redevelopment area (the "Redevelopment Area"), and the adoption of the redevelopment project described in the Redevelopment Plan (the "Redevelopment Plan"). The hearing will be held at Independence City Hall, 111 E. Maple Avenue, Independence, MO 64050. All taxing districts and interested parties will be given the opportunity to attend the hearing and/or to submit comments to the Commission prior to the date of the hearing.

The proposed Redevelopment Area, which contains approximately 16 acres, is located at the intersection of East 23rd Street and Hub Drive in Independence, Missouri. The Redevelopment Area is generally bounded by East 23rd Street to the north. Hub Drive and related right of way to the east, East 25th Street to the south, and a residential subdivision and commercial lot to the west.

The Redevelopment Plan calls for one Redevelopment Project which seeks to eliminate blight, implement certain private improvements and public infrastructure improvements, increase property values, create economic stability and implement the Comprehensive Plan of the City. The primary purpose of the Redevelopment Project is to remodel and/ or tear down portions of blighted buildings and redevelop the Redevelopment Area into a remodeled and newly constructed grocery-anchored shopping center development for continued use for retail and other commercial purposes. Under the Redevelopment Plan, tax increment financing revenues will be collected to fund reimbursable project costs associated with certain of the improvements. The Redevelopment Plan requires a 50% surplus of payments in lieu of taxes for distribution to the taxing districts in each year.

A copy of the Redevelopment Plan, including a legal description and a map of the proposed Redevelopment Area and the Redevelopment Project, is on file with the office of the City Clerk at Independence City Hall, address listed above, and may be reviewed by any interested party during business hours. A cost-benefit analysis, showing the effects of the Redevelopment Plan on each taxing jurisdiction, is on file with the Redevelopment Plan. The public is invited to submit comments to the Commission prior to the date of the hearing and appear at the hearing and provide evidence and testimony.

ALL INTERESTED PARTIES SHALL BE GIVEN AN OPPORTUNITY TO BE HEARD AT THE PUBLIC HEARING.

The Commission is soliciting alternative proposals for redevelopment of the Redevelopment Area. The Commission seeks only alternative redevelopment plans and redevelopment projects that comply with the Missouri Real Property Tax Increment Allocation Redevelopment Act (the "TIF Act").

All proposed redevelopment plans and/or redevelopment projects must include details regarding the redevelopment project costs including, as appropriate: land acquisition; building design, engineering and construction; site preparation; design, engineering and construction of public infrastructure improvements, including internal streets, parking, grading, utilities, lighting, improvements to public streets and highways; and legal, engineering, accounting, land use planners, architects, feasibility experts costs and fees and other soft costs associated with plan preparation, approval and implementation. All submissions must include a valid and complete redevelopment plan under the TIF Act, including classification of expenses sufficiently detailed to allow analysis in comparison with other submissions, and be in a form that is ready for consideration by the Commission and City Council. Submissions must also include information about the proposed developer, including detail regarding prior development projects and other relevant business experience. If the person or entity submitting the proposal does not own or otherwise control the property in the Redevelopment Area, the submission must include the proposed method of acquiring such ownership or control.

All proposals must be submitted to Tom Scannell, Community Development Director, at City Hall and must be received no later than 10:00 a.m. on May 1, 2023, after which time proposals will not be accepted. Proposals that are submitted, including the proposed Redevelopment Plan, will be available for review through the office of the City Clerk.

All submissions shall be judged on: (i) the qualifications of the applicant; (ii) the merit and viability of the proposal for redevelopment described in the submission, including the ability of the applicant to obtain ownership or control of property in the Redevelopment Area; (iii) the quality and detail of the submission, including compliance with the TIF Act; (iv) the ability of the submission to aid in eliminating blight from the Redevelopment Area; and (v) the ability of the proposal to accomplish any other goals that it may identify.

The Commission and City reserve the right to reject all proposals and publish any additional requests for proposals as may be necessary, and to extend the time period to submit responses to this Notice. All proposals will be considered by the Commission at a meeting to be held at the same time and location as the hearing.

Tax Increment Financing Commission of Independence. Missouri

111 E. Maple Ave.

Independence, MO 64050 Published in the Examiner, Apr 7, 2023

996750

Tax Increment Financing Commission of Independence, Missouri 111 E. Maple Ave. Independence, MO 64050

Notice of Public Hearing relating to the Hub Drive Tax Increment Financing Redevelopment Plan and Project

To: Property Owners (listed below) Date: April 21, 2023

Pursuant to Section 99.830 of the Revised Statutes of Missouri, you are hereby notified that the Tax Increment Financing Commission of Independence, Missouri (the "Commission"), will hold a public hearing at 6:00 p.m. on May 4, 2023, at Independence City Hall, 111 E. Maple Avenue, Independence, MO 64050, to consider the Hub Drive Tax Increment Financing Redevelopment Plan (the "Redevelopment Plan"), the designation of the proposed redevelopment area (the "Redevelopment Plan (the "Redevelopment Project").

The proposed Redevelopment Area, which contains approximately 16 acres, is located at the intersection of East 23rd Street and Hub Drive in Independence, Missouri. The Redevelopment Area is generally bounded by East 23rd Street to the north, Hub Drive and related right of way to the east, East 25th Street to the south, and a residential subdivision and commercial lot to the west.

The Redevelopment Plan calls for one Redevelopment Project which seeks to eliminate blight, implement certain private improvements and public infrastructure improvements, increase property values, create economic stability and implement the Comprehensive Plan of the City. The primary purpose of the Redevelopment Project is to remodel and/or tear down portions of blighted buildings and redevelop the Redevelopment Area into a remodeled and newly constructed grocery-anchored shopping center development for continued use for retail and other commercial purposes. Under the Redevelopment Plan, tax increment financing revenues will be collected to fund reimbursable project costs associated with certain of the improvements. The Redevelopment Plan requires a 50% surplus of payments in lieu of taxes for distribution to the taxing districts in each year.

A copy of the Redevelopment Plan, including a legal description and a map of the proposed Redevelopment Area and the Redevelopment Project, is on file with the office of the City Clerk at Independence City Hall, address listed above, and may be reviewed by any interested party during business hours. A cost-benefit analysis, showing the effects of the Redevelopment Plan on each taxing jurisdiction, is on file with the Redevelopment Plan. Copies of the Redevelopment Plan and cost-benefit analysis may also be obtained by emailing a request to Tom Scannell, Community Development Director at tscannell@indepmo.org. All parties receiving this notice are invited to attend the hearing and/or to submit comments to the Commission (at the office of the City Clerk) prior to the date of the hearing. **ALL INTERESTED PARTIES SHALL BE GIVEN AN OPPORTUNITY TO BE HEARD AT THE PUBLIC HEARING.**


Property Owner List:

25-430-02-49-01-4-00-000 25-430-02-49-01-3-00-000 25-430-09-03-00-0-000

T-L HUB LLC 1 E. Oak Hill Dr, Suite 302 Westmont, IL 60559

USPS Manifest Ma	Page 1						
Mailer's Name & Address Glimore & Bell, P.C. 2405 Grand Blvd., Suite 1100 Kansas City, MO 64108-2521		Permit Number Sequence Number 7-7294			MAC Ver. Number Transtream Class of Mail Mixed		
9414814902829730015382 11244 INDEP HUB TIF PO	T-L HUB LLC 1 E. Osk Hill Dr., Suite 302 Westmont, IL 60559	ERR C	0.600	2.10 4.15			6.85





Mailroom Gilmore & Bell, P.C. 2405 Grand Blvd., Suite 1100 Kansas City, MO 64108-2521



9414 8149 0282 9730 0153 82

T-L HUB LLC 1 E. Oak Hill Dr Suite 302 Westmont, IL 60559

Shipper Ref: INDEP HUB TIF PO Reference 1: 600325.20572

THE EXAMINER

AFFIDAVIT OF PUBLICATION

Notice ID: 7uxDmhDga54tavENvCYu Independence HUB TIF - 600325.20572

> AFFIDAVIT OF PUBLICATION: #1047250 STATE OF MISSOURI, COUNTY OF JACKSON, SS: Faythe King

I, Faythe King, of lawful age, being duly sworn upon oath, deposes and says that I am the Authorized Agent of Examiner, a publication that is a "legal newspaper" as that phrase is defined for the city of Indepenence, for the County of Jackson, in the state of Missouri, that this affidavit is Page 1 of 2 with the full text of the sworn-to notice set forth on the pages that follow, and that the attachment hereto contains the correct copy of what was published in said legal newspaper in consecutive issues on the following dates:

28 Apr 2023

Notary, State of MN, County of Redwood Commission expires January 31, 2025

Printer's Fee: \$116.60



Tax Increment Financing Commission of Independence, Missouri Notice of Public Hearing relating to the Hub Drive

Tax Increment Financing Plan Pursuant to Section 99.830 of the Revised Statutes of Missouri, you are hereby notified that the Tax Increment Financing Commission of Independence, Missouri (the "Commission") will hold a public hearing at 6:00 p.m. on May 4, 2023 to consider approval of the Hub Drive Tax Increment Financing Redevelopment Plan (the "Redevelopment Plan"), the designation of the proposed redevelopment area (the "Redevelopment Area"), and the adoption of the redevelopment project described in the Redevelopment Plan (the "Redevelopment Project"). The hearing will be held at Independence City Hall, 111 E. Maple Avenue, Independence, MO 64050. All taxing districts and interested parties will be given the opportunity to attend the hearing and/or to submit comments to the Commission prior to the date of the hearing.

The proposed Redevelopment Area, which contains approximately 16 acres, is located at the intersection of East 23rd Street and Hub Drive in Independence, Missouri. The Redevelopment Area is generally bounded by East 23rd Street to the north, Hub Drive and related right of way to the east, East 25th Street to the south, and a residential subdivision and commercial lot to the west.

The Redevelopment Plan calls for one Redevelopment Project which seeks to eliminate blight, implement certain private improvements and public infrastructure improvements, increase property values, create economic stability and implement the Comprehensive Plan of the City. The primary purpose of the Redevelopment Project is to remodel and/ or tear down portions of blighted buildings and redevelop the Redevelopment Area into a remodeled and newly constructed grocery-anchored shopping center development for continued use for retail and other commercial purposes. Under the Redevelopment Plan, tax increment financing revenues will be collected to fund reimbursable project costs associated with certain of the improvements. The Redevelopment

Plan requires a 50% surplus of payments in lieu of taxes for distribution to the taxing districts in each year.

A copy of the Redevelopment Plan, including a legal description and a map of the proposed Redevelopment Area and the Redevelopment Project, is on file with the office of the City Clerk at Indepen-dence City Hall, address listed above, and may be reviewed by any interested party during business hours. A cost-benefit analysis, showing the effects of the Redevelopment Plan on each taxing jurisdiction, is on file with the Redevelopment Plan. The public is invited to submit comments to the Commission prior to the date of the hearing and appear at the hearing and provide evidence and testimony.

ALL INTERESTED PARTIES SHALL BE GIVEN AN OPPOR-TUNITY TO BE HEARD AT THE PUBLIC HEARING. Tax Increment Financing Commission of Independence, Missouri 111 E. Maple Ave.

Independence, MO 64050 Published in the Examiner, Apr 28, 2023

1047250

TIF Commission Agenda

May 4, 2023

6:00 PM, City Hall, 111 E. Maple Ave (Ground Floor), Council Chambers

I. WELCOME & INTRODUCTIONS

II. ELECTION OF OFFICERS

III. APPROVAL OF MINUTES

Approval of prior meeting minutes - April 22, 2021

IV. PUBLIC HEARING FOR HUB DRIVE TAX INCREMENT FINANCING REDEVELOPMENT PLAN

A. Public Hearing for Hub Drive Tax Increment Financing Redevelopment Plan
a. Submission of Exhibits
b. Presentations regarding the Plan
c. Public Comments
d. TIF Commission Questions and Discussion

V. DISCUSSION & ACTION

Consider Resolution Recommending Approval of TIF Plan, Approval of the Redevelopment Area, Designation of Blight within the Redevelopment Area, Approval of the Redevelopment Project and Approval of the Developer of Record to the City Council.

VI. OTHER BUSINESS

VII. ADJOURNMENT

RESOLUTION NO. 2023-01

A RESOLUTION OF THE TAX INCREMENT FINANCING COMMISSION OF INDEPENDENCE, MISSOURI RECOMMENDING APPROVAL OF THE HUB DRIVE TAX FINANCING REDEVELOPMENT APPROVAL INCREMENT PLAN, OF THE REDEVELOPMENT AREA, THE DESIGNATION OF BLIGHT WITHIN THE REDEVELOPMENT AREA, APPROVAL OF THE REDEVELOPMENT PROJECT AND APPROVAL OF THE DEVELOPER OF RECORD TO THE CITY COUNCIL OF THE CITY OF **INDEPENDENCE, MISSOURI.**

WHEREAS, the Tax Increment Financing Commission of Independence, Missouri (the "TIF Commission") has been duly formed by the City Council pursuant to Section 99.820.2 of the Revised Statutes of Missouri;

WHEREAS, T-L HUB LLC (the "Developer") submitted a proposal for approval of the Hub Drive Tax Increment Financing Redevelopment Plan (the "TIF Plan") in March of 2023;

WHEREAS, on March 16, 2023, the City mailed written notices of a scheduled TIF Commission public hearing to all taxing districts from which taxable property is included in the proposed Redevelopment Area, in compliance with Section 99.825 and 99.830 of the Revised Statutes of Missouri;

WHEREAS, in accordance with its written procedures relating to bids and proposals for implementation of redevelopment projects, on April 7, 2023, the City published in *The Examiner* a notice of request for proposals and bids, which provided reasonable opportunity for any person to submit proposals and bids for implementation of the Redevelopment Project as proposed in the TIF Plan, in compliance with Section 99.820.1(3) of the Revised Statutes of Missouri;

WHEREAS, on April 7, 2023, the City also published notice in *The Examiner* of the scheduled TIF Commission public hearing to consider the merits of the proposed TIF Plan, in compliance with Section 99.830 of the Revised Statutes of Missouri;

WHEREAS, on April 21, 2023, the City mailed written notices of the scheduled TIF Commission public hearing to all persons in whose name the general taxes for the last preceding year were paid on each lot, block, tract, or parcel of land lying within the Redevelopment Area, in compliance with Section 99.830 of the Revised Statutes of Missouri;

WHEREAS, on April 28, 2023, the City again published notice in *The Examiner* of the scheduled TIF Commission public hearing, in compliance with Section 99.830 of the Revised Statutes of Missouri;

WHEREAS, a copy of the notice of the public hearing has been submitted to the Director of the Department of Economic Development and to the Missouri Department of Revenue, in compliance with Section 99.825 and 99.830 of the Revised Statutes of Missouri;

WHEREAS, on May 4, 2023, at 6:00 p.m., the TIF Commission opened the public hearing to consider the proposed TIF Plan;

WHEREAS, in the public hearing, the TIF Commission accepted written and oral testimony and evidence regarding the proposed TIF Plan from all interested persons, including the Developer and its representatives and City staff;

WHEREAS, the public hearing conducted by the TIF Commission to consider the TIF Plan was open to the public, at which a quorum of the Commissioners were present and acted throughout, and the proper notice of such hearing was given in accordance with all applicable laws including Chapter 610 of the Revised Statutes of Missouri;

WHEREAS, on May 4, 2023, the TIF Commission closed the public hearing to consider the proposed TIF Plan;

WHEREAS, after considering the evidence and testimony received at the public hearing, the TIF Commission now desires to recommend that the City Council make required findings and take certain actions to adopt and implement the TIF Plan.

NOW, THEREFORE, be it resolved by the Tax Increment Financing Commission of Independence, Missouri:

1. <u>Findings</u>. In accordance with Section 99.810 of the Revised Statutes of Missouri, the TIF Commission makes the following findings, and recommends that the City Council by ordinance make the following findings, regarding the TIF Plan:

A. the TIF Plan sets forth in writing a general description of the program to be undertaken to accomplish its objectives, including the estimated redevelopment project costs, the anticipated sources of funds to pay the costs, evidence of the commitments to finance the project costs, the anticipated type and term of the sources of funds to pay costs, the anticipated type and terms of the obligations to be issued, the most recent equalized assessed valuation of the property within the Redevelopment Area which is to be subjected to payments in lieu of taxes and economic activity taxes pursuant to Section 99.845 of the Revised Statutes of Missouri, an estimate as to the equalized assessed valuation after redevelopment, and the general land uses to apply in the Redevelopment Area;

B. the Redevelopment Area is blighted as set forth in the Blight Study attached to the TIF Plan as <u>Exhibit 6</u> performed by a certified urban planner, which is incorporated herein by reference. The TIF Plan is accompanied by an affidavit, signed by the Developer, attesting to the blighting elements of the Redevelopment Area attached to the TIF Plan as <u>Exhibit 9</u>, which is incorporated herein by reference;

C. the proposed redevelopment satisfies the "but for" test set forth in Section 99.810 of the Revised Statutes of Missouri, in that the Redevelopment Area has not been subject to growth and development through investment by private enterprise and would not reasonably be anticipated to be developed without the adoption of tax increment financing, and the TIF Plan is accompanied by an affidavit, signed by the Developer, attesting to this statement;

D. the TIF Plan is in conformance with the Comprehensive Plan for the development of the City as a whole;

E. the TIF Plan contains both estimated dates of completion of the redevelopment project and estimated dates for the retirement of obligations incurred to finance redevelopment project costs, and said dates are not be more than twenty-three (23) years from the adoption of an ordinance approving a Redevelopment Project within the Redevelopment Area;

F. a Relocation Plan has been developed for relocation assistance for businesses and residences, and the relocation of any business or residents in the Redevelopment Area, if necessary, will take place in accordance with the Relocation Plan attached to the TIF Plan as <u>Exhibit 8</u>;

G. the TIF Plan is accompanied by a Cost Benefit Analysis and other evidence and documentation from Developer which contains sufficient information to evaluate whether the TIF Plan as proposed is financially feasible, showing the economic impact of the TIF Plan on each taxing district and political subdivision, and that the proposed project is financially feasible, but only if TIF assistance is provided;

H. the TIF Plan does not include the initial development or redevelopment of any gambling establishment;

I. the area selected for the Redevelopment Project includes only those parcels of real property and improvements thereon which will be directly and substantially benefited by the Project improvements; and

J. no alternative proposals for redevelopment of the Redevelopment Area have been received in response to the April 7, 2023 advertisement.

2. <u>Recommendations</u>. The TIF Commission recommends that the City Council take the following actions with respect to the TIF Plan:

A. adopt an ordinance to make the findings recommended in Section 1 above, designate the Redevelopment Area as a redevelopment area as provided in Section 99.805(11), RSMo, declare that the Redevelopment Area is a blighted area, and approve the TIF Plan;

B. adopt an ordinance which approves the Redevelopment Project and activates the collection of tax increment financing within the Redevelopment Project; and

C. declare the Developer to be the developer of record for Redevelopment Project and enter into a redevelopment agreement with the Developer to provide for the terms and conditions under which the Redevelopment Project will be implemented and reimbursement will be provided to the Developer for eligible reimbursable project costs.

APPROVED BY THE TAX INCREMENT FINANCING COMMISSION OF INDEPENDENCE, MISSOURI THIS _ 4 _ DAY OF MAY, 2023.

By: UMart Chair of the TIF Commission